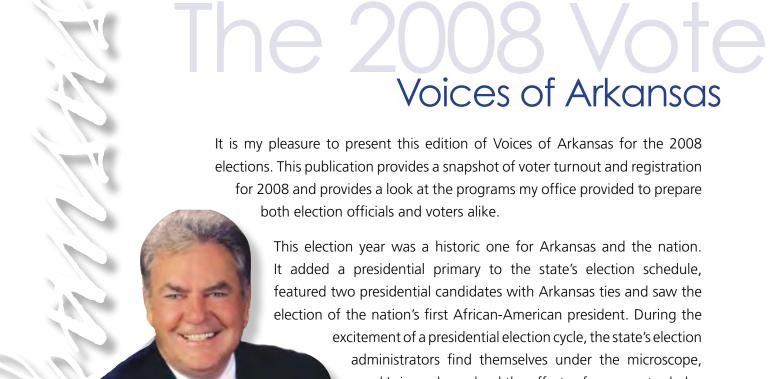


A Report on Voting Trends in the Natural state



citement of a presidential election cycle, the state's election administrators find themselves under the microscope, and I sincerely applaud the efforts of our county clerks, election commissioners and poll workers. Even in the face of torrential storms, they remained dedicated to conducting the people's business.

I hope you will find this information both interesting and useful. Detailed election results are always available from the Elections Division, so please contact my office if we can be of help to you.

Charle Secretary of State

# Table of Contents

The 2008 Vote A Tale of Two Primaries	3
Continuing Education Training Election Officials	4
Preparing for the Election Maintenance, Testing & Voter Outreach	5
Voting Systems in Arkansas	6
VoteNaturally.com All You Need To Know Abo Voting in the Natural State	ut 7
The 2008 Vote Turnout by Party	8
The Presidential Primary Early & Absentee Voting	9
Turnout by County	10
The Preferential Primary Early & Absentee Voting	16

Turnout by County	17
The General Election Early & Absentee Voting	18
Congressional District Results	19
The Race for President	20
Ballot Issue Results	22
Turnout History	32
Voter Registration 2008	33
Voter Application Sources	34
Voter Demographics	35
New Voter Registrations	36
Total Registered Voters	38
Voter Registration Under NVRA	40
Voters by Congressional District	42
County Clerks of Arkansas	43

rkansas

# The 2008 Vote

### A Tale of Two Primaries



Dodging deadly tornadoes that cut across the northern half of the state, Arkansas weathered its first dedicated Presidential Primary Election on February 5, 2008.

The General Assembly enacted legislation in 2005 to hold an earlier presidential primary in an effort to increase the state's prominence in selecting party nominees. A number of other states followed suit, however, resulting in 24 states with primaries or caucuses held on the same day as Arkansas's.

Election Day on February 5, 2008, was also dramatically affected by deadly tornadoes that swept across the northern third of the

state just as polls neared closing. The storms cut power and damaged some facilities in nine counties: Craighead, Crittenden, Cross, Izard, Jackson, Pope, Sharp, Stone and Van Buren. Thankfully, no poll workers or voters were injured, and voting equipment and ballots remained secured. Because of power outages and widespread damage, four of those counties were forced to delay tabulating and reporting official results, but the Secretary of State was able to certify all results by February 29.

Voter turnout for the new primary was 35 percent of registered voters



(compared to 22 percent in 2004) with almost a third casting early or absentee ballots. This rise in turnout can partly be attributed to strong Arkansas connections in the race: former Governor Mike Huckabee and former First Lady Hillary Clinton were both on the ballot for the Republican and Democratic nominations, respectively.

In the traditional Preferential Primary on May 20, voters went to the polls to select party nominees for county and district offices. Without the draw of presidential candidates or major statewide races on that ballot, however, turnout hit a historic low of 18 percent.

The General Assembly voted in 2009 to end the separate Presidential Primary and return to a unified Preferential Primary in May, which will take effect with the 2012 elections.

## Continuing Education

### Training Election Officials

Preparing the state's election officials is an ongoing effort of the Secretary of State's Elections Division. Leading up to the 2008 elections, representatives of the office made at least one site visit with county election officials in the 72 counties that upgraded voting equipment under the Help America Vote Act (HAVA). Staff also conducted 65 separate training sessions with more than 225 election officials and poll workers participating in sessions held regionally or at the Secretary of State's central training center near the Capitol.

In 2008, the Elections Division conducted numerous training events and meetings in preparation for the historic General Election. In May, staff offered training on the Network of Voters in Arkansas (or NOVA, the statewide voter registration system) for 34 new county clerks and deputy clerks. At the end of the third quarter as the General Election approached, the division conducted a refresher course on NOVA for over 100 county clerks and deputies.





election coordinators attended one of 10 user group meetings. Topics focused on the steps for certifying election results, which begins with thorough logic and accuracy testing of equipment prior to Election Day and continues with tabulation and reconciliation after voting concludes.

Trainers also conducted five workshops for local election administrators at the office's training facility near the Capitol. Eight on-site training sessions for counties that program their own ballots and voting equipment.

# Eection President Maintenance, Testing & Voter Outreach



The Secretary of State's office provided more than \$350,000 in state and federal funds toward maintenance and licensing for the HAVA-compliant voting equipment. It also provided \$136,440 in grant funds to 13 counties for ADA upgrades to polling sites and \$52,639 to the Disability Rights Center to produce a training video and brochures on assisting voters with disabilities.

The Secretary of State's office utilized a surplus in federal HAVA funding to cover half the cost of

voting machine maintenance for each county for the 2008-2009 period.

In preparation for the 2008 General Election, the Secretary of State's office and Arkansas's county clerks conducted a performance-load test on the statewide voter registration system on August 22, 2008. It was performed in conjunction with InfoSENTRY Services, Inc., Election Systems & Software and the Arkansas Department of Information Systems with the following objectives:

- Assess the system's performance at varying levels of demand,
- Test the ability to move data to a secondary site in case of disaster,
- Evaluate recovery from short-term outages, and
- Assess the system's back-up and restoration operations.

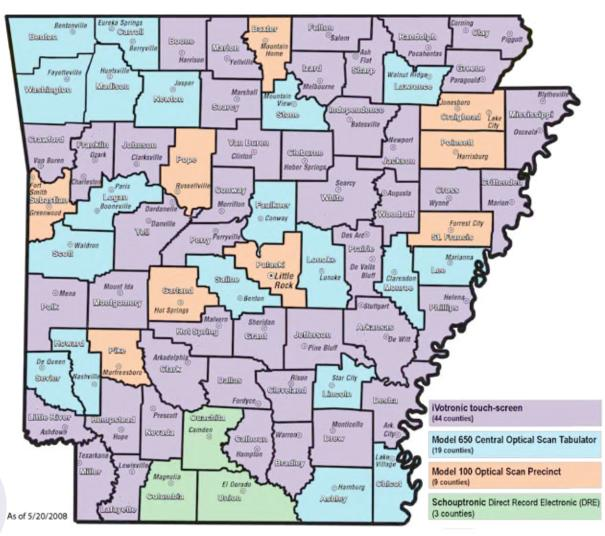
The test showed a number of improvements from the first such

test in 2006, including better memory and CPU resource management. The findings of this test helped guide revisions in programming and procedures to improve the system for all users.

#### **REACHING OUT TO VOTERS**

Voter outreach and election official training remained priority for the Elections Division in order to continue improving procedures implemented under the federal Help America Vote Act. In 2007 alone, Elections personnel conducted more than 275 outreach events around the state, holding voter registration drives and training poll workers on updated voting equipment. Programs were also held for more than 70 groups including schools, civic groups and senior adult centers. Outreach staff also held 158 demonstrations of voting machines, involving approximately 3.500 Arkansans.

# Voting Systems in Arkansas



# VoteNaturally.com

## All You Need to Know About Voting in the Natural State



With voters now familiar with voting equipment that debuted in 2006, the focus for the 2008 elections got back to basics – making sure Arkansans knew how to update their voter registration, where to go vote and what they would find on their ballots.

The office continued to utilize its website www.VoteNaturally.org as a one-stop resource for information on voter registration and voting issues. All voter outreach materials and advertisements pointed to the website for "all you need to know about voting in the Natural State." Especially helpful on the site is a tool that voters can use to look up their own registration address and correct polling site – vital information that, if not up-to-date, can delay voters on Election Day.

The Secretary of State's office developed a statewide multi-media campaign to reach voters in every age group. Ads in more than 340 newspapers along with targeted radio and television spots reminded voters to take a few minutes to check their information before heading to the polls. The office also produced a special election edition of its quarterly **Capitol Report** newsletter with general voting information, as well as a list of state and district candidates on the November ballot.

#### **SOCIAL NETWORKING**

With an eye on emerging media, the Secretary of State's office sought to reach new audiences through social networking Web



sites. More than 2.000 Facebook users either joined the group "RU Ready 2B Heard" or clicked on a rotating ad that targeted Arkansans over 18 years of age. Those ads appeared almost 4.5 million times during the two-month run with a 4 percent response rate. The messages promoted the voter registration deadline, early voting and Election Day voting. The Facebook group page became an outlet for posting voter information and deadline reminders and for answering questions posted by group members.

The Secretary of State produced public service announcements and how-to videos and posted them on the state's YouTube portal at www.arkansas.gov as well as the Secretary of State's website. Other internet tools included banner ads on the home pages of local television affiliates in Little Rock, Fayetteville and Jonesboro.

# Turnout By Party

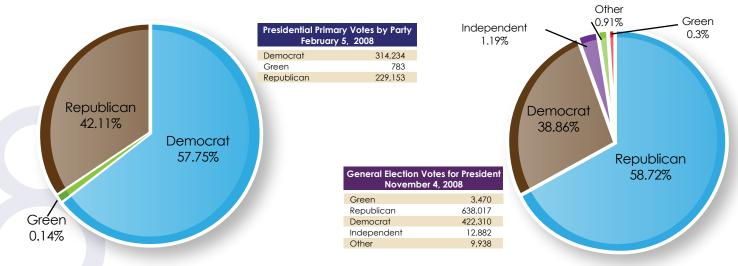
With the new Presidential Primary, the 2008 elections saw mixed results in voter turnout. The February primary turnout improved over 2004, up 13 percent in a race with no incumbent on the ticket. Voters in the state had a particular interest in the presidential race with not one, but two candidates with ties to the state.

In a non-gubernatorial year, the presidential race traditionally

draws Arkansans to the polls. Without that race in the May Preferential Primary, however, turnout dipped to 18 percent, the lowest turnout for a primary in the state's history. The primary election saw 318 candidates file for the 231 state, district and nonpartisan judicial offices up for election in 2008. Of those, only 64 were contested for their party's nomination, none of which were for statewide offices,

which contributed to the low voter turnout for this election.

The historic General Election in November, on the other hand, was among the state's highest turnout in history. About 43 percent of voters cast early or absentee ballots, totaling about 473,600 ballots. Almost 1.1 million — 64.52 percent — of Arkansas's registered voters participated. That's up almost 2 percent from the last presidential election in 2004.



# Presidential Primary Early and Absentee Voting

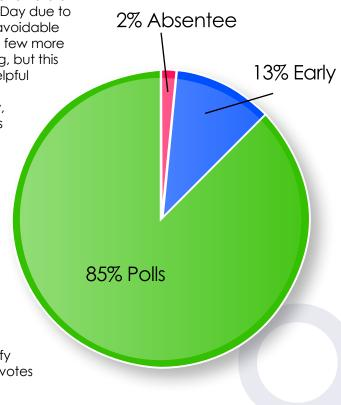
Election officials predicted a heavy turnout for the Presidential Preferential Primary, and many Arkansans took the opportunity to vote early in the week leading up to Election Day. For the Presidential Primary, 15 percent of the state's voters cast their ballots by absentee or early voting.

There are no qualifications on voting early; any qualified voter in the state can choose to vote during the early voting period, which was seven days prior to the primary election on February 5, 2008. Early voting hours during major elections are 8 a.m. to 6 p.m. Monday through Friday and 10 a.m. to 4 p.m. on Saturday, ending at 5 p.m. the day before the election. Voters simply go to the designated early polling site and cast their ballots just as they would at their precincts on Election Day.

Another alternative is absentee voting, which is available to qualified

voters who are unable to vote at their polls on Election Day due to illness, disability or unavoidable absence. It involves a few more steps than early voting, but this option is especially helpful for students, disabled voters and the elderly, as well as those voters whose work or travel schedules conflict with regular voting hours.

Voters cast provisional ballots when their voter status cannot be confirmed or is questioned by a poll watcher. Under state law, county election commissioners review these ballots and notify voters whether those votes could be counted.



<sup>\*</sup>Source: NOVA, based on counties reporting data for Early & Absentee Voting data

## Presidential Primary-Turnout By County

1 10010										
	Joe Biden	Hillary Clinton	Christopher J. Dodd	John Edwards	Mike Gravel	Dennis J. Kucinich	Barack Obama	Bill Richardson	Uncommitted	Grand Totals
Statewide	0.16%	70.05%	0.10%	1.87%	0.10%	0.13%	26.25%	0.26%	1.08%	
Arkansas County	15	2,019	3	58	1	1	499	5	35	2,636
Ashley County	11	1,823	5	51	8	3	721	9	47	2,678
Baxter County	4	2,896	3	114	6	5	1,163	21	32	4,244
Benton County	15	9,505	8	194	8	22	3,542	20	83	13,397
Boone County	6	2,480	4	84	1	5	596	11	0	3,187
Bradley County	3	1,099	1	41	8	2	447	5	28	1,634
Calhoun County	4	552	3	21	4	2	167	4	18	775
Carroll County	4	1,868	2	74	4	6	782	4	31	2,775
Chicot County	5	759	3	26	1	1	682	3	28	1,508
Clark County	4	2,385	0	74	6	1	864	20	46	3,400
Clay County	3	2,053	4	33	2	4	177	14	28	2,318
Cleburne County	5	2,780	0	107	5	7	456	9	60	3,429
Cleveland County	1	1,116	1	27	2	2	137	10	27	1,323
Columbia County	15	1,430	0	44	4	2	770	4	39	2,308
Conway County	11	2,626	7	108	3	4	773	15	44	3,591
Craighead County	16	7,345	6	183	4	3	1,362	8	89	9,016
Crawford County	4	4,008	6	141	4	5	737	17	51	4,973
Crittenden County	6	1,807	7	34	1	3	1,987	3	15	3,863
Cross County	3	1,400	1	38	3	2	397	5	27	1,876
Dallas County	7	761	5	42	3	1	428	7	19	1,273
Desha County	2	1,219	1	18	2	24	518	2	19	1,805
Drew County	4	1,588	1	67	2	0	656	10	27	2,355
Faulkner County	11	6,699	62	180	13	14	2,373	21	123	9,496
Franklin County	1	1,864	3	83	5	4	277	15	13	2,265
Fulton County	4	1,346	5	53	6	1	236	4	20	1,675
Garland County	5	8,843	8	134	3	16	2,695	18	146	11,868
Grant County	5	1,965	0	54	4	3	193	7	44	2,275
Greene County	8	4,111	6	118	2	4	411	10	48	4,718
Hempstead County	8	1,696	1	49	5	5	508	6	29	2,307
Hot Spring County	13	3,489	8	133	1	5	690	18	95	4,452
Howard County	5	1,180	0	31	3	0	334	3	18	1,574
Independence County	20	3,428	6	84	4	1	493	19	55	4,110
Izard County	9	1,462	1	49	2	1	221	10	32	1,787
Jackson County	8	2,145	4	40	2	2	353	9	26	2,589
Jefferson County	10	6,431	9	91	3	7	4,779	31	42	11,403

	Joe Biden	Hillary Clinton	Christopher J. Dodd	John Edwards	Mike Gravel	Dennis J. Kucinich	Barack Obama	Bill Richardson	Uncommitted	Grand Totals
Johnson County	3	2,282	5	71	5	7	376	8	36	2,793
Lafavette County	3	613	0	23	2	1	281	1	21	945
Lawrence County	2	2.103	2	74	2	3	188	3	26	2.403
Lee County	2	609	2	22	2	0	648	3	9	1,297
Lincoln County	0	1,005	2	24	3	2	325	2	27	1,390
Little River County	3	1.265	3	61	0	2	359	9	50	1.752
Logan County	7	2.117	0	80	5	6	321	15	48	2.599
Lonoke County	15	4,439	3	104	10	3	1.000	15	100	5.689
Madison County	1	1,621	3	46	2	0	309	13	28	2,023
Marion County	1	1,201	0	63	3	5	473	3	20	1,769
Miller County	4	2,277	2	60	2	1	892	12	34	3,284
Mississippi County	4	2,762	5	72	2	2	1.170	8	22	4.047
Monroe County	0	893	2	19	3	3	471	4	16	1,411
Montgomery County	2	849	0	32	3	0	184	5	15	1,090
Nevada County	6	887	0	35	4	4	407	9	12	1,364
Newton County	1	653	0	18	0	1	170	2	5	850
Ouachita County	12	2,236	8	94	3	10	1,371	11	74	3,819
Perry County	6	1,270	1	60	2	0	198	9	30	1,576
Phillips County	10	1,258	3	55	10	6	1,358	6	28	2,734
Pike County	4	1,076	2	48	3	1	99	2	55	1,290
Poinsett County	2	2,750	4	64	2	1	262	5	24	3,114
Polk County	11	1,321	3	47	5	4	348	5	29	1,773
Pope County	9	3,346	5	138	5	4	736	10	68	4,321
Prairie County	0	1,118	0	38	1	0	163	3	18	1,341
Pulaski County	44	31,242	21	477	25	45	24,025	66	372	56,317
Randolph County	6	2,224	1	65	3	3	221	11	31	2,565
Saline County	9	9,231	6	232	19	15	2,022	25	139	11,698
Scott County	12	1,150	2	99	4	1	213	14	73	1,568
Searcy County	3	531	1	10	0	5	89	1	0	640
Sebastian County	14	7,030	3	211	9	13	2,122	28	106	9,536
Sevier County	3	1,080	1	38	3	3	179	5	32	1,344
Sharp County	5	2,066	6	62	3	7	316	6	29	2,500
St. Francis County	2	1,603	1	25	0	1	1,505	10	22	3,169
Stone County	1	1,270	3	52	6	4	213	8	46	1,603
Union County	8	2,257	3	64	2	10	1,256	21	35	3,656
Van Buren County	3	1,715	4	83	4	3	300	10	25	2,147
Washington County	17	12,032	4	208	19	34	5,021	33	103	17,471
White County	16	5,635	9	141	9	13	933	25	75	6,856
Woodruff County	3	1,114	2	27	2	0	271	1	8	1,428
Yell County	6	1,827	2	53	3	2	257	6	23	2,179
Totals	515	220,136	308	5,873	325	393	82,476	810	3,398	314,234

### Presidential Primary-Turnout By County

	TOURS THIS THE TOUR TOUR TOUR TOUR							
	Rudy Giuliani	Mike Huckabee	John McCain	Ron Paul	Mitt Romney	Fred Thompson	Uncommitted	Grand Totals
Statewide	0.29%	60.46%	20.22%	4.79%	13.53%	0.27%	0.43%	
Arkansas County	5	845	296	40	83	17	6	1,292
Ashley County	4	1,163	298	23	100	2	6	1,596
Baxter County	14	2,157	1,186	234	1,261	21	24	4,897
Benton County	71	12,449	4,585	1,357	3,897	35	58	22,452
Boone County	8	2,434	772	237	342	12	0	3,805
Bradley County	1	556	150	11	60	1	0	779
Calhoun County	4	321	65	22	30	2	1	445
Carroll County	4	1,598	600	205	258	5	11	2,681
Chicot County	1	333	93	6	54	2	1	490
Clark County	2	1,044	286	33	88	3	10	1,466
Clay County	2	690	125	25	76	3	2	923
Cleburne County	9	2,134	635	170	435	5	16	3,404
Cleveland County	2	572	163	34	52	1	2	826
Columbia County	7	1,281	429	58	151	5	3	1,934
Conway County	5	1,014	229	72	133	3	5	1,461
Craighead County	19	3,676	955	172	845	11	15	5,693
Crawford County	24	3,602	1,016	236	719	14	15	5,626
Crittenden County	6	1,260	326	35	271	12	7	1,917
Cross County	4	916	222	17	96	9	1	1,265
Dallas County	1	423	122	22	37	i	4	610
Desha County	0	363	96	13	29	3	3	507
Drew County	0	839	269	31	93	5	5	1.242
Faulkner County	17	4,936	1,565	419	1.045	26	25	8,033
Franklin County	6	898	311	69	178	3	2	1,467
Fulton County	2	526	178	62	117	6	5	896
Garland County	31	5,939	1,819	482	1,618	17	77	9,983
Grant County	4	1.252	349	99	141	3	9	1,857
Greene County	4	1,868	329	59	246	8	11	2,525
Hempstead County	2	994	179	17	96	2	4	1.294
Hot Spring County	4	1,487	457	131	203	5	16	2,303
Howard County	4	566	165	20	59	6	5	825
Independence County	6	1,851	504	86	243	2	10	2,702
Izard County	3	627	226	62	175	8	7	1,108
Jackson County	4	612	200	17	52	4	6	895
Jefferson County	7	2.488	684	131	371	10	16	3.707

	Rudy Giuliani	Mike Huckabee	John McCain	Ron Paul	Mitt Romney	Fred Thompson	Uncommitted	Grand Totals
Johnson County	4	1,095	318	77	190	5	7	1,696
Lafayette County	1	359	75	23	44	4	1	507
Lawrence County	6	602	166	39	89	4	3	909
Lee County	1	273	90	6	26	3	1	400
Lincoln County	5	421	101	19	29	0	3	578
Little River County	1	696	173	13	94	5	3	985
Logan County	7	1,051	366	100	172	5	10	1,711
Lonoke County	14	3,104	1,148	284	909	19	23	5,501
Madison County	1	1,111	282	151	181	2	12	1,740
Marion County	4	871	392	101	341	3	8	1,720
Miller County	7	2,813	415	78	359	4	5	3,681
Mississippi County	3	1,311	349	25	199	1	5	1,893
Monroe County	4	454	105	15	31	2	0	611
Montgomery County	4	570	185	63	93	1	3	919
Nevada County	0	373	139	18	56	4	2	592
Newton County	0	551	191	70	78	0	4	894
Ouachita County	9	1,419	453	92	188	8	16	2,185
Perry County	1	569	185	62	107	4	2	930
Phillips County	3	643	225	19	53	2	5	950
Pike County	2	639	122	28	35	3	4	833
Poinsett County	3	959	210	19	141	1	7	1,340
Polk County	13	1,308	374	123	156	15	10	1,999
Pope County	12	3,166	872	212	560	5	11	4,838
Prairie County	3	454	115	27	53	3	2	657
Pulaski County	83	14,893	7,237	1,599	4,818	85	209	28,924
Randolph County	4	738	194	41	145	4	5	1,131
Saline County	34	6,747	2,711	528	1,789	34	58	11,901
Scott County	3	697	201	60	85	4	5	1,055
Searcy County	0	417	188	132	77	2	2	818
Sebastian County	41	5,860	2,264	501	1,624	33	42	10,365
Sevier County	3	525	181	18	98	0	3	828
Sharp County	7	1,006	388	64	194	3	9	1,671
St. Francis County	4	844	304	16	132	3	2	1,305
Stone County	4	906	199	80	100	2	7	1,298
Union County	8	2,198	646	91	415	7	10	3,375
Van Buren County	3	1,091	318	87	149	8	4	1,660
Washington County	49	8,729	3,154	1,073	2,666	45	62	15,778
White County	13	4,506	1,166	235	720	20	23	6,683
Woodruff County	1	191	70	12	17	0	2	293
Yell County	6	683	187	75	130	3	9	1,093
Totals	658	138,557	46,343	10,983	30,997	628	987	229,153

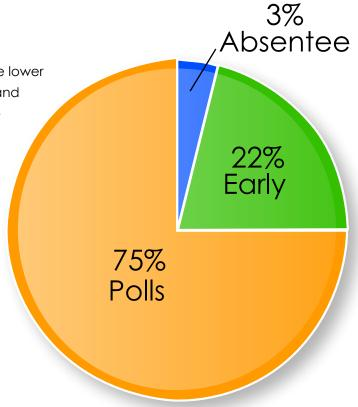
### Presidential Primary-Turnout By County

Statewide	Jared A. Ball	Cynthia McKinney	Kent Mesplay	Kat Swift	Uncommitted	Grand Totals
Arkansas County 1 1 1 1 0 2 2 Ashley County 1 0 0 0 2 4 Baxter County 1 0 0 0 2 4 Baxter County 1 1 0 0 0 11 Benton County 5 1 1 4 1 0 11 Benton County 5 1 1 5 1 4 0 Bradley County 1 5 1 1 4 0 Bradley County 0 0 0 0 1 3 Calhoun County 0 0 0 0 0 1 3 Calhoun County 0 0 0 0 0 0 0 0 0 Carroll County 2 4 1 0 0 10 Carroll County 0 0 2 0 0 0 0 0 0 0 0 Carroll County 0 0 0 0 0 0 0 0 0 0 0 0 0 0 0 0 0 0 0	10.240/	20.059/	7 700/	E 070/	EE 049/	
Ashley County 1 0 0 2 4 4 Baxter County 1 4 1 0 111 Benton County 5 11 4 1 0 111 Benton County 5 11 6 1 4 0 Braton County 5 11 6 1 4 0 Bradley County 1 5 11 6 1 4 0 Bradley County 0 0 0 0 0 1 3 3 Calhoun County 0 0 0 0 0 0 0 0 0 0 0 0 0 0 0 0 0 0 0	10.34 /0	20.00 /0				5
Baxter County         1         4         1         0         11           Benton County         5         11         6         1         43           Boone County         1         5         1         4         0           Bradley County         0         0         0         1         3           Calhoun County         0         0         0         0         0           Carroll County         2         4         1         0         10           Chicot County         0         2         0         0         2           Clark County         0         2         0         0         2           Clark County         1         0         0         0         2           Clark County         1         0         0         0         2           Clark County         1         0         0         0         3           Cleveland County         1         0         0         0         0         0           Cleveland County         1         0         0         0         0         5           Cleveland County         1         4         0         0	1	0		•	=	7
Benton County         5         11         6         1         43           Boone County         1         5         1         4         0           Bradley County         0         0         0         1         3           Calhoun County         0         0         0         0         0           Carroll County         2         4         1         0         10           Chicot County         0         2         0         0         2           Clark County         0         2         0         0         2           Clark County         1         0         0         0         0           Clebure County         1         0         0         0         5	1				•	17
Boone County         1         5         1         4         0           Bradley County         0         0         0         1         3           Calhoun County         0         0         0         0         0           Carroll County         2         4         1         0         10           Chicot County         0         2         0         0         2           Clay County         1         0         0         0         3           Cleburne County         1         0         0         0         0         0           Cleburne County         1         0         0         0         0         0         0         0           Cleburne County         1         0         0         0         0         0         0         0         0         0	5	•	•	•		66
Bradley County         0         0         1         3           Calhoun County         0         0         0         0           Carroll County         2         4         1         0         10           Chicot County         0         2         0         0         2           Clark County         0         2         0         0         2           Clay County         1         0         0         0         3           Cleburne County         1         0         0         0         3           Cleveland County         1         0         0         0         0         0           Cleveland County         1         0	1					11
Calhoun County 0 0 0 0 0 0 0 0 0 0 0 0 0 0 0 0 0 0 0	0			•		4
Carroll County						0
Chicot County 0 2 0 0 0 2 0 0 0 2 0 0 0 2 0 0 0 2 0 0 0 0 2 0	-	-		•		17
Clark County 0 2 0 0 0 2 Clay County 1 0 0 2 0 0 0 3 Cleburne County 1 0 0 0 0 0 3 Cleburne County 2 1 1 2 1 5 Cleveland County 1 0 0 0 0 0 0 Columbia County 2 0 0 0 0 5 Conway County 2 1 2 0 0 0 0 5 Craighead County 1 1 4 0 0 0 6 Craighead County 1 1 4 0 0 0 6 Craighead County 2 2 1 1 1 1 1 1 1 Crittenden County 2 2 0 0 1 1 1 11 Crittenden County 0 0 1 0 0 1 0 6 Cross County 0 1 0 0 1 0 0 1 Dallas County 0 1 0 0 1 0 0 1 Dallas County 0 0 1 0 0 1 0 0 1 Desha County 0 0 1 0 0 0 1 Desha County 0 0 1 0 0 0 1 Desha County 0 0 1 0 0 0 1 Desha County 0 0 1 0 0 0 1 Faulkner County 0 1 0 0 0 1 Carlonty 0 1 0 0 0 1 0 0 1 Carlonty 0 1 0 0 0 1 Carlonty 0 1 0 0 0 1 0 0 1 Carlonty 0 1 0 0 0 1 0 0 1 Carlonty 0 1 0 0 0 1 0 0 0 1 Carlonty 0 1 0 0 0 0 0 0 0 0 0 0 0 0 0 0 0 0 0			· ·			4
Clay County  1 0 0 0 0 3  Cleburne County 2 1 2 1 2 1 5  Cleveland County 1 0 0 0 0 0 0  Columbia County 2 0 0 0 0 5  Conway County 2 1 2 0 0 0 5  Craighead County 1 4 0 0 0 6  Crawford County 2 2 0 0 1 1 11  Crawford County 2 2 2 0 0 1 1 11  Crawford County 0 0 0 1 0 6  Cross County 0 1 0 0 1 0 6  Cross County 0 1 0 0 1 0 6  Cross County 0 1 0 0 1 0 0 1  Dallas County 0 1 0 0 1 0 0 1  Dallas County 0 1 0 0 1 8  Desha County 0 0 1 0 0 0 1  Desha County 0 0 1 0 0 0 1  Faulkner County 0 1 1 0 0 0 1  Franklin County 0 1 1 0 0 0 1  Faulkner County 0 1 1 0 0 0 0 1  Faulkner County 0 1 1 0 0 0 0 0 0 0 0 0 0 0 0 0 0 0 0						4
Cleburne County       2       1       2       1       5         Cleveland County       1       0       0       0       0         Columbia County       2       0       0       0       5         Conway County       2       1       2       0       5         Craighead County       1       4       0       0       6         Crawford County       2       2       0       1       11         Crittenden County       0       0       1       0       6         Cross County       0       0       1       0       6         Cross County       0       1       0       0       1         Dallas County       0       1       0       0       1         Desha County       0       1       0       0       1         Desha County       0       0       0       0       1         Desha County       0       0       0       0       3         Drew County       0       0       0       0       1         Faulk County       0       0       0       1       2         Fullton Cou						4
Cleveland County         1         0         0         0         0           Columbia County         2         0         0         0         5           Conway County         2         1         2         0         5           Crayford County         1         4         0         0         6           Crawford County         2         2         0         1         11           Crittenden County         0         0         1         0         6           Cross County         0         0         1         0         6           Cross County         0         1         0         0         1           Dallas County         0         1         0         0         1           Desha County         0         1         0         0         1           Desha County         0         0         0         0         3           Drew County         0         0         0         0         3           Drew County         4         5         0         1         8           Franklin County         0         2         2         1         2         1 <td></td> <td>•</td> <td></td> <td>•</td> <td></td> <td>11</td>		•		•		11
Columbia County         2         0         0         5           Conway County         2         1         2         0         5           Craighead County         1         4         0         0         6           Crawford County         2         2         0         1         11           Crittenden County         0         0         1         0         6           Cross County         0         1         0         0         1           Dallas County         0         1         0         0         1           Dallas County         0         1         0         0         1           Dallas County         0         1         0         0         1           Desha County         0         0         0         0         1           Desha County         0         0         0         0         3           Drew County         0         1         0         0         1           Fealkner County         4         5         0         1         8           Franklin County         0         2         2         1         2         1         2		•		<u>'</u>		11
Conway County         2         1         2         0         5           Craighead County         1         4         0         0         6           Crawford County         2         2         0         1         11           Crittenden County         0         0         1         0         6           Cross County         0         1         0         0         1           Dallas County         0         1         0         0         1           Desha County         0         0         0         0         1           Desha County         0         0         0         0         1           Desha County         0         0         0         0         3           Drew County         0         0         0         0         3           Drew County         0         1         0         0         1           Fraukline County         4         5         0         1         8           Fraukline County         2         1         0         0         0           Garland County         4         3         2         2         17		•		•	•	7
Craighead County Craighead County Crawford County Crittenden County Crittenden County Crittenden County Crittenden County Crittenden County Cross County Cross County Cross County Cross County Crittenden Count Cross County Cross Count Cross County Cross Count Cross County Cross Count Cross County Cross Count Cross Cou		1				10
Crawford County       2       2       0       1       11         Crittenden County       0       0       1       0       6         Cross County       0       1       0       0       1         Dallas County       0       1       0       0       1         Desha County       0       0       0       0       3         Drew County       0       0       0       0       3         Drew County       0       1       0       0       1         Faulkner County       4       5       0       1       8         Franklin County       0       2       2       1       2         Fulton County       2       1       0       0       0       0         Grankler County       2       1       0       0       0       0       0         Grankler County       4       3       2       2       1 <td>-</td> <td>1</td> <td>_</td> <td>•</td> <td></td> <td>11</td>	-	1	_	•		11
Crittenden County       0       0       1       0       6         Cross County       0       1       0       0       1         Dallas County       0       1       0       0       1         Desha County       0       0       0       0       3         Drew County       0       1       0       0       3         Drew County       0       1       0       0       1         Faulkner County       4       5       0       1       8         Franklin County       0       2       2       1       2         Fulton County       2       1       0       0       0         Garland County       4       3       2       2       17         Grant County       2       0       0       0       2         Greene County       0       1       2       1       13         Hempstead County       0       5       2       3       3         Hot Spring County       1       2       1       1       1         Howard County       0       0       0       0       1         Independe				1		16
Cross County       0       1       0       0       1         Dallas County       0       1       0       0       1         Desha County       0       0       0       0       3         Drew County       0       1       0       0       1         Faulkner County       0       1       0       0       1         Faulkner County       0       2       2       1       2         Fulton County       0       2       2       1       2         Fulton County       2       1       0       0       0         Garland County       4       3       2       2       17         Grant County       2       0       0       0       2         Greene County       0       1       2       1       13         Hempstead County       0       5       2       3       3         Hot Spring County       1       2       1       1       1         Howard County       0       0       0       0       1         Independence County       0       1       1       0       0         Indep	_	_		0		7
Dallas County       0       1       0       0       1         Desha County       0       0       0       0       3         Drew County       0       1       0       0       1         Faulkner County       4       5       0       1       8         Franklin County       0       2       2       1       2         Fulton County       2       1       0       0       0         Garland County       4       3       2       2       17         Grant County       2       0       0       0       2         Greene County       0       1       2       1       13         Hempstead County       0       5       2       3       3         Hot Spring County       1       2       1       1       1         Howard County       0       0       0       0       1         Independence County       0       1       1       0       8         Izard County       0       1       0       0       2		1			1	2
Desha County       0       0       0       0       3         Drew County       0       1       0       0       1         Faulkner County       4       5       0       1       8         Franklin County       0       2       2       1       2         Fulton County       2       1       0       0       0         Garland County       4       3       2       2       17         Grant County       2       0       0       0       2         Greene County       0       1       2       1       13         Hempstead County       0       5       2       3       3         Hot Spring County       1       2       1       1       10         Howard County       0       0       0       0       1         Independence County       0       1       1       0       8         Izard County       0       1       0       0       2	•	1	•	0	1	2
Drew County       0       1       0       0       1         Faulkner County       4       5       0       1       8         Franklin County       0       2       2       1       2         Fulton County       2       1       0       0       0         Garland County       4       3       2       2       17         Grant County       2       0       0       0       2         Greene County       0       1       2       1       13         Hempstead County       0       5       2       3       3         Hot Spring County       1       2       1       1       10         Howard County       0       0       0       0       1         Independence County       0       1       1       0       8         Izard County       0       1       0       0       2		I			1 2	3
Faulkner County       4       5       0       1       8         Franklin County       0       2       2       1       2         Fulton County       2       1       0       0       0         Garland County       4       3       2       2       17         Grant County       2       0       0       0       2         Greene County       0       1       2       1       13         Hempstead County       0       5       2       3       3         Hot Spring County       1       2       1       1       10         Howard County       0       0       0       0       1         Independence County       0       1       1       0       8         Izard County       0       1       0       0       2	-	1		•	-	
Franklin County     0     2     2     1     2       Fulton County     2     1     0     0     0       Garland County     4     3     2     2     17       Grant County     2     0     0     0     2       Greene County     0     1     2     1     13       Hempstead County     0     5     2     3     3       Hot Spring County     1     2     1     1     10       Howard County     0     0     0     0     1       Independence County     0     1     1     0     8       Izard County     0     1     0     0     2		 		U 1		2 18
Fulton County 2 1 0 0 0 0 0 Garland County 4 3 2 2 177 Grant County 4 3 2 2 177 Grant County 2 0 0 0 0 2 2 1 13 13 13 13 14 15 15 15 15 15 15 15 15 15 15 15 15 15	•	•	-	1		7
Garland County 4 3 2 2 17  Grant County 2 0 0 0 0 2  Greene County 0 1 2 1 13  Hempstead County 0 5 2 3 3 3  Hot Spring County 1 2 1 1 1 10  Howard County 0 0 0 0 0 1  Independence County 0 1 1 1 0 8  Izard County 0 1 0 0 0 2				'		3
Grant County     2     0     0     0     2       Greene County     0     1     2     1     13       Hempstead County     0     5     2     3     3       Hot Spring County     1     2     1     1     10       Howard County     0     0     0     0     1       Independence County     0     1     1     0     8       Izard County     0     1     0     0     2	_		-	•	-	28
Greene County 0 1 2 1 13 Hempstead County 0 5 2 3 3 3 Hot Spring County 1 2 1 1 10 Howard County 0 0 0 0 0 1 Independence County 0 1 1 0 8 Izard County 0 1 0 0 0 2						4
Hempstead County     0     5     2     3     3       Hot Spring County     1     2     1     1     10       Howard County     0     0     0     0     1       Independence County     0     1     1     0     8       Izard County     0     1     0     0     2	_	1		1		17
Hot Spring County 1 2 1 1 1 10 Howard County 0 0 0 0 0 1 Independence County 0 1 1 0 8 Izard County 0 1 0 0 2		 		1		13
Howard County         0         0         0         0         1           Independence County         0         1         1         0         8           zard County         0         1         0         0         2	•	•	_	•		15
Independence County 0 1 1 0 8  Izard County 0 1 0 2	•		•	<u>'</u>		15
Izard County 0 1 0 2	-	U	-	-		•
		1	•			10
	U		-			3
Jackson County         1         0         0         0         2           Jefferson County         1         1         2         0         3	1	U				3 7

	Jared A. Ball	Cynthia McKinney	Kent Mesplay	Kat Swift	Uncommitted	Grand Totals
Johnson County	1	4	1	0	7	13
Lafayette County	1	0	0	0	2	3
Lawrence County	0	1	0	1	4	6
Lee County	0	0	0	0	1	1
Lincoln County	0	0	0	0	0	0
Little River County	0	0	0	0	5	5
Logan County	0	0	2	1	3	6
Lonoke County	2	7	6	1	10	26
Madison County	2	3	1	0	3	9
Marion County	1	1	0	0	2	4
Miller County	1	0	1	0	5	7
Mississippi County	0	1	1	1	3	6
Monroe County	0	1	1	0	1	3
Montgomery County	0	1	0	0	3	4
Nevada County	0	0	0	0	3	3
Newton County	0	4	0	0	2	6
Ouachita County	2	0	0	2	6	10
Perry County	1	2	1	2	3	9
Phillips County	0	0	0	0	1	1
Pike County	2	2	0	0	3	7
Poinsett County	0	0	2	0	8	10
Polk County	2	6	0	0	2	10
Pope County	1	3	0	1	5	10
Prairie County	0	1	1	0	3	5
Pulaski County	8	19	7	8	59	101
Randolph County	2	0	0	0	4	6
Saline County	0	0	1	1	8	10
Scott County	0	1	0	0	7	8
Searcy County	1	0	0	0	0	1
Sebastian County	1	5	3	2	15	26
Sevier County	1	0	1	0	2	4
Sharp County	0	1	0	2	5	8
St. Francis County	0	0	0	0	1	1
Stone County	4	3	1	2	3	13
Union County	2	1	0	0	3	6
Van Buren County	0	1	1	0	5	7
Washington County	7	27	2	3	27	66
White County	1	0	0	0	9	10
Woodruff County	0	0	0	0	1	1
Yell County	1	0	1	0	9	11
Totals	81	157	61	46	438	783

## Preferential Primary Early and Absentee Voting

Although turnout was expected to be lower for the May 20 Preferential Primary and Nonpartisan Judicial Election, more Arkansans voted early than they had earlier in 2008. A quarter of the state's ballots were cast during the 15-day early voting period for this primary. Seventy-five percent of voters still opted to head to their polling sites on Election Day.



Preferential Primary-Turnout By County

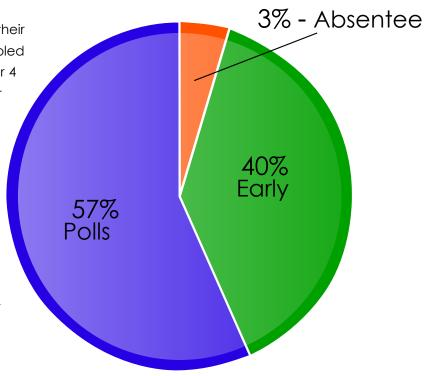
Arkansas         11,478         2624         22.86%         Lee         5,793           Ashley         12,250         3,867         31.57%         Lincoln         6,786           Baxter         28,412         3,656         12.87%         Little River         7,917           Benton         97,839         19,232         19.66%         Logan         12,174           Boone         20,650         3,290         15.93%         Lonoke         34,046           Bradley         5,778         2,188         37.87%         Madison         8,411           Calhoun         3,688         379         10.28%         Marion         10,445           Carroll         13,680         4,693         34,31%         Miller         23,224           Chicot         7,628         2,121         27,81%         Mississippi         22,304	2,438 1,869 2,200 3,091 7,256 1,788 2,899 6,784 3,019 1,584	42.09% 27.54% 27.79% 25.39% 21.31% 21.26% 27.75% 29.21% 13.54%
Baxter         28,412         3,656         12.87%         Little River         7,917           Benton         97,839         19,232         19.66%         Logan         12,174           Boone         20,650         3,290         15.93%         Lonoke         34,046           Bradley         5,778         2,188         37.87%         Madison         8,411           Calhoun         3,688         379         10.28%         Marion         10,445           Carroll         13,680         4,693         34.31%         Miller         23,224	2,200 3,091 7,256 1,788 2,899 6,784 3,019	27.79% 25.39% 21.31% 21.26% 27.75% 29.21%
Benton         97,839         19,232         19.66%         Logan         12,174           Boone         20,650         3,290         15.93%         Lonoke         34,046           Bradley         5,778         2,188         37.87%         Madison         8,411           Calhoun         3,688         379         10.28%         Marion         10,445           Carroll         13,680         4,693         34.31%         Miller         23,224	3,091 7,256 1,788 2,899 6,784 3,019	25.39% 21.31% 21.26% 27.75% 29.21%
Boone         20,650         3,290         15.93%         Lonoke         34,046           Bradley         5,778         2,188         37.87%         Madison         8,411           Calhoun         3,688         379         10.28%         Marion         10,445           Carroll         13,680         4,693         34.31%         Miller         23,224	7,256 1,788 2,899 6,784 3,019	21.31% 21.26% 27.75% 29.21%
Bradley         5,778         2,188         37.87%         Madison         8,411           Calhoun         3,688         379         10.28%         Marion         10,445           Carroll         13,680         4,693         34.31%         Miller         23,224	1,788 2,899 6,784 3,019	21.26% 27.75% 29.21%
Calhoun       3,688       379       10.28%       Marion       10,445         Carroll       13,680       4,693       34.31%       Miller       23,224	2,899 6,784 3,019	27.75% 29.21%
Carroll 13,680 4,693 34.31% Miller 23,224	6,784 3,019	29.21%
	3,019	
Chicot 7 600 0 101 07 010/ Microscies 00 004		13 54%
Chicot 7,628 2,121 27.81% Mississippi 22,304	1 584	10.07/0
Clark 10,882 3,240 29.77% Monroe 5,276	1,001	30.02%
Clay 10,722 3,801 35.45% Montgomery 5,248	1,451	27.65%
Cleburne 17,714 3,561 20.10% Nevada 5,604	2,015	35.96%
Cleveland 5,112 1,222 23.90% Newton 5,625	605	10.76%
Columbia 16,389 645 3.94% Ouachita 19,976	4,436	22.21%
Conway 12,246 2,888 23.58% Perry 6,581	2,467	37.49%
Craighead 50,261 6,013 11.96% Phillips 16,117	5,088	31.57%
Crawford 27,727 3,854 13.90% Pike 5,757	2,171	37.71%
Crittenden 28,110 4,012 14.27% Poinsett 12,898	3,359	26.04%
Cross 11,201 3,916 34.96% Polk 11,665	1,078	9.24%
Dallas 5,223 1,229 23.53% Pope 30,576	3,783	12.37%
Desha 9,439 2,184 23.14% Prairie 4,736	1,495	31.57%
	30,684	13.89%
Faulkner 57,410 6,280 10.94% Randolph 10,085	2,013	19.96%
Franklin 9,797 931 9.50% Saline 59,992	10,542	17.57%
Fulton 7,346 2,227 30.32% Scott 6,115	2,590	42.35%
Garland 70,852 1,284 1.81% Searcy 5,514	2,474	44.87%
Grant 10,036 2,512 25.03% Sebastian 62,170	5,385	8.66%
Greene 21,104 6,302 29.86% Sevier 6,516	3,115	47.81%
Hempstead 10,618 2,319 21.84% Sharp 11,434	1,039	9.09%
Hot Spring 18,699 2,789 14.92% St. Francis 18,068	3,639	20.14%
Howard 7,232 3,008 41.59% Stone 7,803	1,291	16.54%
Independence 18,430 5,670 30.77% Union 29,430	7,517	25.54%
Izard 7,560 2,299 30.41% Van Buren 10,022	3,019	30.12%
Jackson 8,925 2,731 30.60% Washington 92,797	6,081	6.55%
Jefferson 48,236 8,791 18.22% White 42,894	8,465	19.73%
Johnson 12,571 4,132 32.87% Woodruff 4,641	1,789	38.55%
Lafayette 4,192 233 5.56% Yell 9,062	1,717	18.95%
	287,730	18.00%

<sup>\*</sup>As reported via phone poll of each county — No statewide race in this election

# General Election Early and Absentee Voting

The number of Arkansas voters casting their ballots before Election Day almost doubled from the primary in May. For the November 4 General Election, 43 percent cast early or absentee ballots, up from 15 percent in May. This helped ease the potential for congestion at the polls for what promised to be a heavy turnout.

For this and other elections in the state, the county clerk's office serves as the early voting site in most counties. However, Arkansas law permits county boards of election commissioners to offer additional sites outside the courthouse.



# Congressional District Results

#### U.S.Congress/District 2

	Danial Suits Write-In	Deb McFarland <i>Green</i>	Congressman Vic Snyder Democrat	Grand Totals	Registered Voters	Voter Turnout
Conway	0	1,662	6,012	7,674	12,578	61.01%
Faulkner	616	9,480	26,880	36,976	63,193	58.51%
Perry	9	1,072	2,902	3,983	6,715	59.31%
Pulaski	0	30,195	120,587	150,782	238,350	63.26%
Saline	0	12,362	29,533	41,895	63,431	66.05%
Van Buren	0	1,819	4,390	6,209	10,218	60.77%
White	34	6,775	17,395	24,204	44,794	54.03%
Yell	6	1,033	4,604	5,643	9,368	60.24%
Totals	665	64,398	212,303	277,366	448,647	61.82%
Percentage	0.24%	23 22%	76 54%			

#### U.S.Congress/District 3

	Abel Noah Tomlinson <i>Green</i>	Congressman John Boozman <i>Republican</i>	Grand Totals	Registered Voters	Voter Turnout
Benton	12,787	59,922	72,709	106,461	68.30%
Boone	2,500	11,807	14,307	22,084	64.78%
Carroll	2,908	7,302	10,210	14,493	70.45%
Crawford	3,309	16,203	19,512	29,402	66.36%
Franklin	989	5,089	6,078	10,078	60.31%
Johnson	1,555	6,115	7,670	13,145	58.35%
Madison	1,210	4,800	6,010	8,716	68.95%
Marion	1,556	4,883	6,439	10,881	59.18%
Newton	783	3,021	3,804	5,761	66.03%
Pope	3,952	17,378	21,330	32,111	66.43%
Sebastian	7,700	33,335	41,035	65,218	62.92%
Washington	19,601	45,341	64,942	100,071	64.90%
Totals	58,850	215,196	274,046	418,421	65.50%
Percentage	21 47%	78 53%			

#### U.S.Congress/District 4

	U.S. Congressman				
	Mike Ross	Joshua Drake	Grand	Registered	Voter
	Democrat	Green	Totals	Voters	Turnout
Ashley	7,144	864	8,008	12,675	63.18%
Bradley	3,464	345	3,809	5,939	64.14%
Calhoun	1,792	291	2,083	3,701	56.28%
Chicot	4,721	435	5,156	7,835	65.81%
Clark	7,429	1,160	8,589	12,440	69.04%
Cleveland	2,896	420	3,316	5,251	63.15%
Columbia	7,480	1,244	8,724	16,952	51.46%
Dallas	2,874	305	3,179	5,316	59.80%
Desha	4,019	308	4,327	8,893	48.66%
Drew	5,547	627	6,174	11,142	55.41%
Garland	32,906	8,284	41,190	72,890	56.51%
Grant	5,398	1,048	6,446	10,296	62.61%
Hempstead	6,264	717	6,981	11,027	63.31%
Hot Spring	9,786	1,732	11,518	19,353	59.52%
Howard	4,194	423	4,617	7,449	61.98%
Jefferson	25,660	2,527	28,187	50,518	55.80%
Lafayette	2,370	320	2,690	4,268	63.03%
Lincoln	3,755	442	4,197	6,902	60.81%
Little River	4,298	506	4,804	8,185	58.69%
Logan	6,597	1,067	7,664	12,511	61.26%
Miller	11,212	2,520	13,732	24,653	55.70%
Montgomery	2,888	537	3,425	5,398	63.45%
Nevada	3,176	298	3,474	5,782	60.08%
Ouachita	8,179	1,054	9,233	20,528	44.98%
Pike	3,340	509	3,849	5,860	65.68%
Polk	5,763	1,348	7,111	11,984	59.34%
Scott	3,250	519	3,769	6,278	60.04%
Sevier	3,773	566	4,339	6,762	64.17%
Union	13,003	2,187	15,190	30,514	49.78%
Totals	203,178	32,603	235,781	411,302	57.33%
Percentage	86.17%	13.83%			

### The Race for President/Vice President

	Cynthia McKinney Rosa Clemente Green	Gloria La Riva Eugene Puryear Socialism & Liberation	John McCain Sarah Palin Republican	Ralph Nader Matt Gonzalez Independent	Barack Obama Joe Biden Democrat	Bob Barr Wayne Allyn Root Libertarian	Chuck Baldwin Darrell L. Castle Constitution	Grand Totals	Voter Turnout
Arkansas County	12	6	4,185	98	2,619	19	39	6,978	59.29%
Ashley County	54	17	5,406	112	2,976	39	38	8,642	68.18%
Baxter County	75	16	12,852	278	6,539	125	96	19,981	66.92%
Benton County	143	34	51,124	706	23,331	417	318	76,073	71.46%
Boone County	63	17	10,575	209	4,435	94	81	15,474	70.07%
Bradley County	27	12	2,262	32	1,680	11	17	4,041	68.04%
Calhoun County	6	7	1,462	29	691	14	8	2,217	59.90%
Carroll County	58	6	6,083	131	4,172	76	53	10,579	72.99%
Chicot County	7	0	2,119	24	3,043	13	2	5,208	66.47%
Clark County	29	10	4,608	116	4,267	31	33	9,094	73.10%
Clay County	23	7	3,032	137	2,244	38	30	5,511	50.74%
Cleburne County	79	25	7,962	198	2,951	57	66	11,338	62.83%
Cleveland County	25	13	2,451	75	911	17	13	3,505	66.75%
Columbia County	50	6	5,861	39	3,554	25	23	9,558	56.38%
Conway County	33	18	4,691	150	3,149	58	39	8,138	64.70%
Craighead County	55	10	18,881	481	11,294	145	102	30,968	57.93%
Crawford County	77	29	14,688	331	5,238	79	90	20,532	69.83%
Crittenden County		44	7,650	88	10,330	50	36	18,255	59.43%
Cross County	15	15	4,393	79	2,580	27	21	7,130	61.22%
Dallas County	15	6	1,757	34	1,471	13	22	3,318	62.42%
Desha County	17	13	1,999	50	2,569	20	10	4,678	52.60%
Drew County	19	21	3,860	64	2,598	29	19	6,610	59.33%
Faulkner County	115	19	25,362	401	14,955	172	155	41,179	65.16%
Franklin County	40	2	4,411	100	1,869	32	21	6,475	64.25%
Fulton County	17	7	2,702	76	1,819	27	28	4,676	61.20%
Garland County	152	19	26,825	513	15,899	204	107	43,719	59.98%
Grant County	22	12	5,023	123	1,562	30	21	6,793	65.98%
Greene County	71	14	8,578	276	4,541	78	54	13,612	62.29%
Hempstead County		22	4,273	96	2,869	27	36	7,349	66.65%
Hot Spring County		15	7,209	256	4,288	68	48	11,955	61.77%
Howard County	22	.7	2,957	76	1,746	22	16	4,846	65.06%
Independence Cou		19	8,255	197	3,688	34	60	12,299	69.56%
Izard County	25	9	3,193	105	1,792	38	56	5,218	66.31%
Jackson County	27	19	3,118	159	2,207	29	23	5,582	60.61%
Jefferson County	92	64	10,655	230	18,465	89	94	29,689	58.77%
Johnson County	43	10	4,922	120	3,034	28	23	8,180	62.23%

1	Cynthia McKinney		John McCain Sarah Palin	Ralph Nader	Barack Obama	Bob Barr	Chuck Baldwin	Grand Totals	Voter
	Rosa Clemente Green	Eugene Puryear Socialism & Liberation	Republican	Matt Gonzalez Independent	Joe Biden Democrat	Wayne Allyn Root Libertarian	Darrell L. Castle Constitution	Totals	Turnout
Lafayette County	14	9	1,685	35	1,133	20	6	2,902	67.99%
Lawrence County	34	19	3,357	193	2,138	30	59	5,830	56.12%
Lee County	4	1	1,454	25	2,263	13	3	3,763	63.83%
Lincoln County	21	27	2,513	80	1,710	27	28	4,406	63.84%
Little River County	16	8	3,247	75	1,753	32	21	5,152	62.94%
Logan County	37	6	5,350	161	2,286	34	33	7,907	63.20%
Lonoke County	64	14	17,242	284	5,968	85	84	23,741	65.04%
Madison County	31	1	3,972	100	2,144	17	63	6,328	72.60%
Marion County	27	8	4,524	100	2,384	54	65	7,162	65.82%
Miller County	26	22	9,913	117	4,869	56	60	15,063	61.10%
Mississippi County	y 37	34	6,976	170	6,667	60	66	14,010	59.66%
Monroe County	7	4	1,754	42	1,615	17	10	3,449	64.14%
Montgomery Cour	nty 24	5	2,365	83	1,092	25	28	3,622	67.10%
Nevada County	12	9	2,062	44	1,474	17	17	3,635	62.87%
Newton County	16	43	2,588	89	1,182	18	24	3,960	68.74%
Ouachita County	18	7	5,427	113	4,346	29	20	9,960	48.52%
Perry County	33	8	2,743	96	1,352	22	25	4,279	63.72%
Phillips County	38	17	3,097	69	5,695	40	13	8,969	54.76%
Pike County	14	5	2,727	78	1,089	34	19	3,966	67.68%
Poinsett County	23	9	4,903	201	2,742	25	25	7,928	59.52%
Polk County	30	8	5,473	106	1,957	50	57	7,681	64.09%
Pope County	48	4	15,568	293	6,002	89	75	22,079	68.76%
Prairie County	18	10	2,223	59	1,048	12	11	3,381	70.13%
Pulaski County	362	67	70,212	966	88,854	544	338	161,343	67.69%
Randolph County	15	9	3,615	119	2,469	41	51	6,319	60.97%
Saline County	151	30	30,981	562	12,695	152	82	44,653	70.40%
Scott County	19	4	2,791	77	1,053	33	18	3,995	63.63%
Searcy County	23	12	2,726	64	961	28	33	3,847	69.10%
Sebastian County	100	30	28,637	458	13,673	173	141	43,212	66.26%
Sevier County	21	6	3,125	95	1,291	23	19	4,580	67.73%
Sharp County	31	11	4,535	160	2,436	45	34	7,252	61.12%
St. Francis County		5	3,917	70	5,486	11	9	9,505	51.17%
Stone County	24	5	3,534	104	1,598	32	27	5,324	65.93%
Union County	20	7	10,677	86	6,190	75	124	17,179	56.30%
Van Buren County		7	4,276	144	2,151	42	53	6,703	65.60%
Washington Count		35	37,963	628	29,021	317	244	68,380	68.33%
White County	130	41	19,467	359	6,732	130	96	26,955	60.18%
Woodruff County	18	14	1,206	72	1,412	25	14	2,761	59.41%
Yell County	47	8	3,808	116	2,003	24	30	6,036	64.43%
Totals	3,470	1,139	638,017	12,882	422,310	4,776	4,023	1,086,617	64.52%
Percentage	0.32%	0.10%	58.72%	1.19%	38.86%	0.44%	0.37%		

## Qualification of Vot

Proposed Constitutional Amendment 1

	For	Against	Grand Totals
Arkansas County	4,836	1,620	6,456
Ashley County	5,917	2,238	8,155
Baxter County	12,691	5,380	18,071
Benton County	51,478	16,765	68,243
Boone County	9,500	3,977	13,477
Bradley County	2,751	991	3,742
Calhoun County	1,470	585	2,055
Carroll County	6,950	2,790	9,740
Chicot County	3,825	1,173	4,998
Clark County	6,610	1,970	8,580
Clay County	3,716	1,144	4,860
Cleburne County	7,547	3,046	10,593
Cleveland County	2,284	1,058	3,342
Columbia County	5,270	2,109	7,379
Conway County	5,560	2,135	7,695
Craighead County	20,393	6,557	26,950
Crawford County	14,212	4,894	19,106
Crittenden County	12,015	4,273	16,288
Cross County	5,236	1,406	6,642
Dallas County	2,176	892	3,068
Desha County	2,987	1,166	4,153
Drew County	4,662	1,584	6,246
Faulkner County	27,613	10,070	37,683
Franklin County	4,420	1,719	6,139
Fulton County	2,846	1,410	4,256
Garland County	28,379	10,048	38,427
Grant County	4,773	1,707	6,480
Greene County	9,287	2,845	12,132
Hempstead County	5,032	1,736	6,768
Hot Spring County	8,200	3,030	11,230
Howard County	3,378	1,157	4,535
Independence County	8,295	3,129	11,424
Izard County	3,406	1,409	4,815
Jackson County	3,749	1,431	5,180
Jefferson County	20,079	6,664	26,743
Johnson County	5,745	2,016	7,761
Lafayette County	1,951	694	2,645

# ers/Election Officers

	For	Against	<b>Grand Totals</b>	
Lawrence County	4,049	1,439	5,488	
Lee County	2,335	959	3,294	
Lincoln County	2,945	1,025	3,970	
Little River County	3,671	1,077	4,748	
Logan County	5,436	2,050	7,486	
Lonoke County	16,093	6,036	22,129	
Madison County	4,045	1,750	5,795	
Marion County	4,565	1,901	6,466	
Miller County	10,583	3,133	13,716	
Mississippi County	9,385	2,937	12,322	
Monroe County	2,312	901	3,213	
Montgomery County	2,297	1,040	3,337	
Nevada County	2,453	918	3,371	
Newton County	2,185	1,370	3,555	
Ouachita County	6,384	2,619	9,003	
Perry County	2,747	1,207	3,954	
Phillips County	5,559	2,367	7,926	
Pike County	2,631	1,057	3,688	
Poinsett County	5,409	1,955	7,364	
Polk County	4,979	2,001	6,980	
Pope County	14,821	5,638	20,459	
Prairie County	2,247	947	3,194	
Pulaski County	103,447	37,895	141,342	
Randolph County	4,352	1,350	5,702	
Saline County	25,758	15,357	41,115	
Scott County	2,670	1,099	3,769	
Searcy County	2,237	1,138	3,375	
Sebastian County	29,668	10,282	39,950	
Sevier County	3,189	1,027	4,216	
Sharp County	4,734	1,755	6,489	
St. Francis County	6,337	2,275	8,612	
Stone County	3,371	1,506	4,877	
Union County	9,690	4,142	13,832	
Van Buren County	4,467	1,761	6,228	
Washington County	44,217	17,459	61,676	
White County	17,470	6,994	24,464	
Woodruff County	2,004	597	2,601	
Yell County	4,147	1,544	5,691	
Totals	714,128	267,326	981,454	
Percentage	72.76%	27.24%		

Proposed Constitutional Amendment 2

100000	1 001 131110	HOLIGIT (III	<u>ICHAITICH</u>	
	For	Against	Grand Totals	
Arkansas County	4,276	2,005	6,281	
Ashley County	5,326	2,599	7,925	
Baxter County	12,462	5,131	17,593	
Benton County	50,899	15,469	66,368	
Boone County	8,382	4,570	12,952	
Bradley County	2,411	1,230	3,641	
Calhoun County	1,320	686	2,006	
Carroll County	6,438	3,044	9,482	
Chicot County	3,475	1,470	4,945	
Clark County	6,050	2,355	8,405	
Clay County	3,412	1,317	4,729	
Cleburne County	6,155	4,250	10,405	
Cleveland County	2,007	1,256	3,263	
Columbia County	4,784	2,363	7,147	
Conway County	4,936	2,573	7,509	
Craighead County	20,624	6,510	27,134	
Crawford County	13,424	5,207	18,631	
Crittenden County	11,037	4,574	15,611	
Cross County	4,738	1,708	6,446	
Dallas County	2,015	977	2,992	
Desha County	2,700	1,306	4,006	
Drew County	4,235	1,841	6,076	
Faulkner County	26,173	10,242	36,415	
Franklin County	3,977	2,005	5,982	
Fulton County	2,618	1,515	4,133	
Garland County	26,809	10,451	37,260	
Grant County	4,408	1,962	6,370	
Greene County	8,523	3,144	11,667	
Hempstead County	4,621	1,989	6,610	
Hot Spring County	7,706	3,310	11,016	
Howard County	3,035	1,390	4,425	
Independence County	7,627	3,440	11,067	
Izard County	3,138	1,588	4,726	
Jackson County	3,385	1,640	5,025	
Jefferson County	18,141	7,973	26,114	
Johnson County	5,274	2,309	7,583	
Lafayette County	1,777	833	2,610	

## Sessions

	For	Against	Grand Totals
Lawrence County	3,558	1,740	5,298
Lee County	2,058	1,151	3,209
Lincoln County	2,728	1,190	3,918
Little River County	3,293	1,311	4,604
Logan County	5,102	2,273	7,375
Lonoke County	14,941	6,660	21,601
Madison County	3,758	1,879	5,637
Marion County	4,276	1,922	6,198
Miller County	10,128	3,164	13,292
Mississippi County	8,611	3,362	11,973
Monroe County	2,012	1,136	3,148
Montgomery County	2,149	1,144	3,293
Nevada County	2,239	1,044	3,283
Newton County	1,899	1,489	3,388
Ouachita County	5,802	3,031	8,833
Perry County	2,402	1,418	3,820
Phillips County	4,996	2,628	7,624
Pike County	2,433	1,177	3.610
Poinsett County	5,189	2,077	7.266
Polk County	4,718	2,048	6,766
Pope County	14,292	5,786	20,078
Prairie County	2,016	1,113	3,129
Pulaski County	91,134	46,834	137,968
Randolph County	3,994	1,513	5.507
Saline County	25,312	15,128	40,440
Scott County	2.466	1,213	3,679
Searcy County	1,913	1,303	3.216
Sebastian County	28,709	10,358	39,067
Sevier County	2,960	1,163	4,123
Sharp County	4,624	1,930	6,554
St. Francis County	5,674	2,724	8,398
Stone County	3,083	1,690	4,773
Union County	8,922	4,511	13,433
Van Buren County	4.043	2.081	6.124
Washington County	43,505	16,412	59.917
White County	15,908	8,017	23,925
Woodruff County	1,733	798	2,531
Yell County	3,773	1,786	5,559
Totals	664,671	292,436	957.107
IUIAIS	69.45%	292,400	907,107

Proposed Constitutional Amendment 3

1000000		<u> </u>	
	For	Against	Grand Totals
Arkansas County	4,117	2,480	6,597
Ashley County	4,437	3,801	8,238
Baxter County	12,759	6,334	19,093
Benton County	45,084	27,585	72,669
Boone County	8,352	5,991	14,343
Bradley County	2,144	1,639	3,783
Calhoun County	1,142	1,012	2,154
Carroll County	6,247	3,944	10,191
Chicot County	3,385	1,659	5,044
Clark County	5,763	3,108	8,871
Clay County	3,146	2,068	5,214
Cleburne County	6,215	4,883	11,098
Cleveland County	1,884	1,549	3,433
Columbia County	4,406	3,374	7,780
Conway County	5,023	2,908	7,931
Craighead County	18,375	11,605	29,980
Crawford County	11,701	8,120	19,821
Crittenden County	11,545	4,957	16,502
Cross County	4,303	2,456	6,759
Dallas County	1,767	1,345	3,112
Desha County	2,703	1,598	4,301
Drew County	3,691	2,623	6,314
Faulkner County	24,365	14,839	39,204
Franklin County	3,801	2,513	6,314
Fulton County	2,792	1,680	4,472
Garland County	26,592	14,597	41,189
Grant County	4,021	2,665	6,686
Greene County	8,125	5,530	13,655
Hempstead County	4,155	2,819	6,974
Hot Spring County	7,290	4,337	11,627
Howard County	2,399	2,224	4,623
Independence County	6,703	5,139	11,842
Izard County	3,031	1,982	5,013
Jackson County	3,371	2,000	5,371
Jefferson County	19,478	8,414	27,892
Johnson County	4,934	2,966	7,900
Lafayette County	1,534	1,195	2,729
		,	, -

ottery

	For	Against	Grand Totals
Lawrence County	3,226	2,429	5,655
_ee County	2,202	1,109	3,311
incoln County	2,655	1,524	4,179
Little River County	2,843	1,950	4,793
ogan County	4,926	2,875	7,801
onoke County	14,733	8,231	22,964
Madison County	3,615	2,567	6,182
Marion County (	4,341	2,268	6,609
Ailler County	8,359	5,631	13,990
/lississippi County	8,441	4,448	12,889
Monroe County	2,047	1,225	3,272
Nontgomery County	2,055	1,406	3,461
levada County	2,129	1,305	3,434
lewton County	2,057	1,667	3,724
Duachita County	5,510	3,906	9,416
Perry County	2,522	1,573	4,095
Phillips County	5.622	2.462	8.084
Pike County	2,047	1,775	3,822
Poinsett County	4,768	2,970	7,738
Polk County	4,377	2,977	7,354
Pope County	12,782	8,665	21,447
Prairie County	1,959	1,295	3,254
Pulaski County	104,147	46,165	150,312
Randolph County	4,091	1,945	6,036
Saline County	26,974	16,477	43,451
Scott County	2,366	1,538	3,904
Searcy County	2,017	1,546	3,563
Sebastian County	26,926	14,923	41,849
Sevier County	2,353	2,008	4,361
Sharp County	4,369	2,626	6,995
St. Francis County	5,701	3,019	8,720
Stone County	2,559	2,571	5,130
Inion County	7,847	6,913	14,760
an Buren County	3,831	2,674	6,505
Vashington County	42,454	23,304	65,758
Vhite County	13,088	12,530	25,618
Voodruff County	1,732	904	2,636
'ell County	3,671	2,127	5,798
Totals Totals	648,122	383,467	1,031,589
Percentage	62.83%	37.17%	

# Adoption/Foster P

Proposed Initiated Act
------------------------

	For	Against	Grand Totals
rkansas County	3,724	2,919	6,643
shley County	5,390	2,900	8,290
laxter County	11,502	7,387	18,889
lenton County	42,832	29,630	72,462
Soone County	9,151	5,279	14,430
radley County	2,299	1,516	3,815
alhoun County	1,304	791	2,095
arroll County	5,672	4,519	10,191
chicot County	2,790	2,080	4,870
Clark County	4,798	4,021	8,819
Clay County	3,251	1,957	5,208
Eleburne County	6,803	4,273	11,076
Eleveland County	2,161	1,286	3,447
Columbia County	4,764	3,000	7,764
Conway County	4,730	3,184	7,914
raighead County	18,083	11,718	29,801
Crawford County	12,364	7,527	19,891
rittenden County	9,917	6,594	16,511
cross County	4,349	2,436	6,785
Pallas County	1,881	1,242	3,123
Desha County	2,402	1,853	4,255
Prew County	3,865	2,510	6,375
aulkner County	22,127	17,082	39,209
ranklin County	3,833	2,443	6,276
ulton County	2,942	1,505	4,447
arland County	22,749	18,222	40,971
Grant County	4,187	2,464	6,651
Greene County	8,181	4,684	12,865
lempstead County	4,400	2,472	6,872
lot Spring County	6,781	4,802	11,583
loward County	3,196	1,450	4,646
ndependence County	7,570	4,365	11,935
zard County	3,183	1,840	5,023
ackson County	3,177	2,139	5,316
efferson County	14,755	12,674	27,429
lohnson County	4,623	3,334	7,957

		For	$\mathcal{G}$

Lawrence County 1,766 1,521 3,228 1,100 1,766 1,532 3,328 1,100 1,766 1,532 3,328 1,100 1,532 3,328 1,100 1,532 3,328 1,100 1,532 3,328 1,100 1,532 3,328 1,100 1,533 4,108 1,100 1,533 1,544 1,100 1,500 1,		For	Against	Grand Totals
Lee County 1,796 1,532 3,328   Lincoln County 2,455 1,553 4,108   Lincoln County 3,133 1,671 4,804   Logan County 4,898 2,778 7,716   Lonoke County 1,3,546 9,466 23,012   Madison County 3,746 2,251 6,097   Marion County 4,104 2,570 6,674   Millier County 9,428 4,572 14,000   Mississipi County 7,335 5,281 12,616   Monroe County 1,1844 1,385 3,229   Montgomery County 1,244 1,385 3,229   Montgomery County 2,194 1,262 3,496   Nevada County 2,194 1,262 3,496   Nevada County 5,410 3,888 9,298   Perry County 5,410 3,888 9,298   Perry County 2,471 1,347 3,818   Peirs County 4,493 3,571 8,009   Phillips County 4,493 3,571 8,009   Phillips County 4,903 2,556 7,459   Polic County 1,3204 1,277 3,271   Polic Sounty 4,903 2,556 7,459   Polic County 1,3204 1,277 3,271   Prairie County 4,903 2,556 7,459   Polic County 4,903 1,327 3,271   Prairie County 4,904 1,237 3,271   Prairie County 4,904 1,237 3,271   Prairie County 4,909 1,909 43,228   Scott County 2,199 1,909 43,228   Scott County 2,499 1,909 43,228   Scott County 4,588 1,278 3,566   Scott County 4,588 2,447 7,035   St. Francis County 4,586 3,593 3,539   Stone County 1,566 1,139 2,645   Washington County 1,566 1,139 3,648   Washington County 1,566 1,139 3,648   Washington County 1,566 1,139 3,648   Washington County 1,566 1,139 4,265	Lawrence County	3.541	2.100	5.641
Lincoln County	,			
Little River County	Lincoln County			
Logan County				
Lonoke County 13,546 9,466 23,012 Madison County 3,746 2,351 6,097 Marion County 4,104 2,570 6,674 Miller County 9,428 4,572 14,000 Miller County 7,335 5,281 12,616 Monroe County 1,844 1,385 3,229 Montgomery County 2,034 1,462 3,496 Nevada County 2,194 1,262 3,456 Nevada County 2,348 1,391 3,739 Ouachita County 5,410 3,888 9,298 Perry County 5,410 3,888 9,298 Perry County 2,375 1,735 4,110 Phillips County 4,438 3,571 8,009 Pike County 2,471 1,347 3,818 Poinsett County 4,847 2,833 7,680 Polik County 4,903 2,556 7,459 Pope County 13,204 8,117 21,321 Prairie County 4,903 2,556 7,459 Pope County 13,204 8,117 21,321 Prairie County 6,725 82,489 149,784 Randolph County 3,705 2,260 5,965 Saline County 2,4199 19,029 43,228 Scott County 2,499 1,291 3,370 Searcy County 2,499 1,291 3,370 Searcy County 2,288 1,278 3,370 Searcy County 2,499 1,290 43,228 Scott County 4,588 1,278 3,566 Sebastian County 4,588 2,447 7,035 St. Francis County 4,946 3,593 8,539 Stone County 4,946 8,593 8,592 Milliottic County 4,548 4,40,945 1			2,778	
Madison County         3,746         2,351         6,097           Marion County         4,104         2,570         6,674           Millier County         9,428         4,572         14,000           Mississipi County         7,335         5,281         12,616           Monroe County         1,844         1,385         3,229           Montgomery County         2,034         1,462         3,496           Nevada County         2,194         1,262         3,466           Nevdon County         2,348         1,391         3,739           Ouachita County         5,410         3,888         9,298           Perry County         2,375         1,735         4,110           Phillips County         4,438         3,571         8,009           Pike County         2,471         1,347         3,818           Poinsett County         4,847         2,833         7,680           Polik County         4,847         2,833         7,680           Polik County         4,903         2,556         7,459           Pope County         13,204         8,117         21,321           Pulaski County         67,295         82,489         149,784				
Marion County         4,104         2,570         6,674           Miller County         9,428         4,572         14,000           Mississippi County         7,335         5,281         12,616           Monroe County         1,844         1,385         3,229           Mortgomery County         2,034         1,462         3,496           Nevada County         2,194         1,262         3,456           Newton County         2,348         1,391         3,739           Ouachita County         5,410         3,888         9,298           Perry County         2,375         1,735         4,110           Phillips County         4,438         3,571         8,009           Pike County         2,471         1,347         3,818           Poinsett County         4,847         2,833         7,680           Polk County         4,903         2,556         7,459           Poles County         4,903         2,556         7,459           Poles County         4,903         2,556         7,459           Poles County         4,903         2,566         7,459           Poles County         4,903         2,566         7,459	Madison County			
Miler County 9,428 4,572 14,000 Mississippi County 7,335 5,281 12,616 Monroe County 1,844 1,385 3,229 Montgomery County 2,034 1,462 3,496 Nevada County 2,194 1,262 3,456 Nevada County 2,194 1,262 3,456 Nevada County 2,348 1,391 3,739 Ouachita County 5,410 3,888 9,298 Perry County 2,2375 1,735 4,110 Phillips County 4,438 3,571 8,009 Pike County 2,471 1,347 3,818 Poinsett County 4,847 2,833 7,680 Polk County 4,897 2,833 7,680 Polk County 4,903 2,556 7,459 Pope County 13,204 8,117 21,321 Prairie County 2,034 1,237 3,271 Pulaski County 6,7295 82,489 149,784 Randolph County 3,705 2,260 5,965 Saline County 2,4199 19,029 43,228 Scott County 2,489 1,281 3,870 Searcy County 2,288 1,278 3,566 Sebastian County 2,463 16,899 41,542 Sebastian County 2,973 1,352 4,325 Sharp County 4,946 3,593 8,539 Stone County 3,160 1,959 5,119 Union County 3,160 1,959 5,119 Union County 3,348 2,242 6,490 Washington County 3,348 2,542 6,490 Washington County 3,3461 2,387 5,848 Totals 586,248 440,945 1,027,193	Marion County			
Monroe County         1,844         1,385         3,229           Montgomery County         2,034         1,462         3,496           Nevada County         2,194         1,262         3,456           Newton County         2,348         1,391         3,739           Ouachita County         5,410         3,888         9,298           Perry County         2,375         1,735         4,110           Phillips County         4,438         3,571         8,009           Pike County         2,471         1,347         3,818           Poinsett County         4,847         2,833         7,680           Polik County         4,903         2,556         7,459           Pope County         1,3204         8,117         21,321           Prairie County         2,034         1,237         3,271           Pulaski County         67,295         82,489         149,784           Randolph County         3,705         2,260         5,965           Saline County         24,199         19,029         43,228           Scott County         2,199         19,029         43,228           Scott County         2,288         1,278         3,566		9,428		14,000
Montgomery County         2,034         1,462         3,496           Nevada County         2,194         1,262         3,456           Newton County         2,348         1,391         3,739           Ouachita County         5,410         3,888         9,298           Perry County         2,375         1,735         4,110           Phillips County         4,438         3,571         8,009           Pike County         2,471         1,347         3,818           Poinsett County         4,847         2,833         7,680           Polk County         4,903         2,556         7,459           Pope County         13,204         8,117         21,321           Prairie County         2,034         1,237         3,271           Pulaski County         67,295         82,489         149,784           Randolph County         3,705         2,260         5,965           Saline County         24,199         19,029         43,228           Scott County         2,589         1,281         3,870           Searcy County         2,288         1,278         3,566           Sebastain County         2,643         16,899         41,542	Mississippi County			
Nevada County 2,194 1,262 3,456 Nevton County 2,348 1,391 3,739 Ouachita County 5,410 3,888 9,298 Perry County 5,410 3,888 9,298 Perry County 1,2375 1,735 4,110 Phillips County 4,438 3,571 8,009 Phillips County 2,471 1,347 3,818 Poinsett County 4,847 2,833 7,680 Polik County 4,803 2,556 7,459 Pole County 1,3204 8,117 21,321 Prairie County 1,3204 8,117 21,321 Prairie County 1,3204 8,117 21,321 Prairie County 6,7295 82,489 149,784 Randolph County 3,705 2,260 5,965 Saline County 2,4199 19,029 43,228 Scott County 2,589 1,281 3,870 Searcy County 2,288 1,278 3,566 Sebastian County 2,4643 16,899 41,542 Sevier County 4,588 2,447 7,035 St. Francis County 4,946 3,593 8,539 Stone County 3,160 1,959 5,119 Union County 3,154 3,872 6,490 Washington County 3,154 33,872 6,6413 White County 1,506 1,139 2,645 Yell County 1,506 1,139 2,645 Yell County 3,461 2,387 5,848 Totals S6248 440,945 1,027,193	Monroe County	1,844	1,385	3,229
Nevada County 2,194 1,262 3,456 Nevton County 2,348 1,391 3,739 Ouachita County 5,410 3,888 9,298 Perry County 5,410 3,888 9,298 Perry County 1,2375 1,735 4,110 Phillips County 4,438 3,571 8,009 Phillips County 2,471 1,347 3,818 Poinsett County 4,847 2,833 7,680 Polik County 4,803 2,556 7,459 Pole County 1,3204 8,117 21,321 Prairie County 1,3204 8,117 21,321 Prairie County 1,3204 8,117 21,321 Prairie County 6,7295 82,489 149,784 Randolph County 3,705 2,260 5,965 Saline County 2,4199 19,029 43,228 Scott County 2,589 1,281 3,870 Searcy County 2,288 1,278 3,566 Sebastian County 2,4643 16,899 41,542 Sevier County 4,588 2,447 7,035 St. Francis County 4,946 3,593 8,539 Stone County 3,160 1,959 5,119 Union County 3,154 3,872 6,490 Washington County 3,154 33,872 6,6413 White County 1,506 1,139 2,645 Yell County 1,506 1,139 2,645 Yell County 3,461 2,387 5,848 Totals S6248 440,945 1,027,193	Montgomery County	2,034	1,462	3,496
Ouachita County         5,410         3,888         9,298           Perry County         2,375         1,735         4,110           Phillips County         4,438         3,571         8,009           Pike County         2,471         1,347         3,818           Poinsett County         4,847         2,833         7,680           Polk County         4,903         2,556         7,459           Pope County         13,204         8,117         21,321           Prairie County         2,034         1,237         3,271           Pulaski County         67,295         82,489         149,784           Randolph County         3,705         2,260         5,965           Saline County         24,199         19,029         43,228           Scott County         24,199         19,029         43,228           Scott County         2,589         1,281         3,870           Searcy County         2,288         1,278         3,566           Sebastian County         2,973         1,352         4,325           Sharp County         4,588         2,447         7,035           St. Francis County         4,946         3,593         8,539				
Ouachita County         5,410         3,888         9,298           Perry County         2,375         1,735         4,110           Phillips County         4,438         3,571         8,009           Pike County         2,471         1,347         3,818           Poinsett County         4,847         2,833         7,680           Polk County         4,903         2,556         7,459           Pope County         13,204         8,117         21,321           Prairie County         2,034         1,237         3,271           Pulaski County         67,295         82,489         149,784           Randolph County         3,705         2,260         5,965           Saline County         24,199         19,029         43,228           Scott County         24,199         19,029         43,228           Scott County         2,589         1,281         3,870           Searcy County         2,288         1,278         3,566           Sebastian County         2,973         1,352         4,325           Sharp County         4,588         2,447         7,035           St. Francis County         4,946         3,593         8,539	Newton County	2,348	1,391	3,739
Perry County 2,375 1,735 4,110 Phillips County 4,438 3,571 8,009 Phillips County 2,471 1,347 3,818 Poinsett County 4,847 2,833 7,680 Polk County 4,903 2,556 7,459 Pope County 13,204 8,117 21,321 Prairie County 2,034 1,237 3,271 Pulaski County 67,295 82,489 149,784 Randolph County 3,705 2,260 5,965 Saline County 24,199 19,029 43,228 Scott County 2,589 1,281 3,870 Searcy County 2,288 1,278 3,566 Sebastian County 2,4643 16,899 41,542 Sevier County 2,973 1,352 4,325 Sharp County 4,588 2,447 7,035 St. Francis County 4,946 3,593 8,539 Stone County 4,946 3,593 8,539 Stone County 3,160 1,959 5,119 Union County 3,948 2,542 6,490 Washington County 3,948 2,542 6,490 Washington County 3,948 2,542 6,490 Washington County 1,506 1,139 2,645 Yell County 1,506 1,139 2,645 Yell County 3,461 2,387 5,848 Totals 586,248 440,945 1,027,193	Ouachita County	5,410		9,298
Phillips County       4,438       3,571       8,009         Pike County       2,471       1,347       3,818         Poinsett County       4,847       2,833       7,680         Polk County       4,903       2,556       7,459         Pope County       13,204       8,117       21,321         Prairie County       2,034       1,237       3,271         Pulaski County       67,295       82,489       149,784         Randolph County       3,705       2,260       5,965         Saline County       24,199       19,029       43,228         Scott County       2,589       1,281       3,870         Searcy County       2,288       1,278       3,566         Sebastian County       24,643       16,899       41,542         Sevier County       2,973       1,352       4,325         Sharp County       4,588       2,447       7,035         St. Francis County       4,946       3,593       8,539         Stone County       3,160       1,959       5,119         Union County       9,172       5,391       14,563         Van Buren County       3,948       2,542       6,490	Perry County	2,375	1,735	4,110
Pike County         2,471         1,347         3,818           Poinsett County         4,847         2,833         7,680           Polk County         4,903         2,556         7,459           Pope County         13,204         8,117         21,321           Prairie County         2,034         1,237         3,271           Pulaski County         67,295         82,489         149,784           Randolph County         3,705         2,260         5,965           Saline County         24,199         19,029         43,228           Scott County         2,589         1,281         3,870           Searcy County         2,589         1,281         3,870           Searcy County         2,589         1,281         3,870           Searcy County         2,589         1,278         3,566           Sebastian County         24,643         16,899         41,542           Sevier County         2,973         1,352         4,325           Sharp County         4,588         2,447         7,035           St. Francis County         4,946         3,593         8,539           Stone County         3,160         1,959         5,119		4,438	3,571	8,009
Polk County 4,903 2,556 7,459 Pope County 13,204 8,117 21,321 Prairie County 2,034 1,237 3,271 Pulaski County 67,295 82,489 149,784 Randolph County 3,705 2,260 5,965 Saline County 24,199 19,029 43,228 Scott County 2,589 1,281 3,870 Searcy County 2,288 1,278 3,566 Sebastian County 24,643 16,899 41,542 Sevier County 2,973 1,352 4,325 Sharp County 4,588 2,447 7,035 St. Francis County 4,946 3,593 8,539 Stone County 3,160 1,959 5,119 Union County 9,172 5,391 14,563 Van Buren County 3,948 2,542 6,490 Washington County 16,592 9,300 25,892 Woodruff County 1,506 1,139 2,645 Yell County 3,461 2,387 5,848 Totals 586,248 440,945 1,027,193		2,471	1,347	3,818
Pope County         13,204         8,117         21,321           Prairie County         2,034         1,237         3,271           Pulaski County         67,295         82,489         149,784           Randolph County         3,705         2,260         5,965           Saline County         24,199         19,029         43,228           Scott County         2,589         1,281         3,870           Searcy County         2,288         1,278         3,566           Sebastian County         24,643         16,899         41,542           Sevier County         2,973         1,352         4,325           Sharp County         4,588         2,447         7,035           St. Francis County         4,946         3,593         8,539           Stone County         3,160         1,959         5,119           Union County         9,172         5,391         14,563           Van Buren County         3,948         2,542         6,490           Washington County         16,592         9,300         25,892           Woodruff County         1,506         1,139         2,645           Yell County         3,461         2,387         5,848	Poinsett County	4,847	2,833	7,680
Pope County         13,204         8,117         21,321           Prairie County         2,034         1,237         3,271           Pulaski County         67,295         82,489         149,784           Randolph County         3,705         2,260         5,965           Saline County         24,199         19,029         43,228           Scott County         2,589         1,281         3,870           Searcy County         2,288         1,278         3,566           Sebastian County         24,643         16,899         41,542           Sevier County         2,973         1,352         4,325           Sharp County         4,588         2,447         7,035           St. Francis County         4,946         3,593         8,539           Stone County         3,160         1,959         5,119           Union County         9,172         5,391         14,563           Van Buren County         3,948         2,542         6,490           Washington County         16,592         9,300         25,892           Woodruff County         1,506         1,139         2,645           Yell County         3,461         2,387         5,848	Polk County	4,903	2,556	7,459
Pulaski County       67,295       82,489       149,784         Randolph County       3,705       2,260       5,965         Saline County       24,199       19,029       43,228         Scott County       2,589       1,281       3,870         Searcy County       2,288       1,278       3,566         Sebastian County       24,643       16,899       41,542         Sevier County       2,973       1,352       4,325         Sharp County       4,588       2,447       7,035         St. Francis County       4,946       3,593       8,539         Stone County       3,160       1,959       5,119         Union County       9,172       5,391       14,563         Van Buren County       3,948       2,542       6,490         Washington County       31,541       33,872       65,413         White County       16,592       9,300       25,892         Woodruff County       1,506       1,139       2,645         Yell County       3,461       2,387       5,848         Totals       586,248       440,945       1,027,193		13,204	8,117	21,321
Pulaski County       67,295       82,489       149,784         Randolph County       3,705       2,260       5,965         Saline County       24,199       19,029       43,228         Scott County       2,589       1,281       3,870         Searcy County       2,288       1,278       3,566         Sebastian County       24,643       16,899       41,542         Sevier County       2,973       1,352       4,325         Sharp County       4,588       2,447       7,035         St. Francis County       4,946       3,593       8,539         Stone County       3,160       1,959       5,119         Union County       9,172       5,391       14,563         Van Buren County       3,948       2,542       6,490         Washington County       31,541       33,872       65,413         White County       16,592       9,300       25,892         Woodruff County       1,506       1,139       2,645         Yell County       3,461       2,387       5,848         Totals       586,248       440,945       1,027,193	Prairie County	2,034	1,237	3,271
Saline County       24,199       19,029       43,228         Scott County       2,589       1,281       3,870         Searcy County       2,288       1,278       3,566         Sebastian County       24,643       16,899       41,542         Sevier County       2,973       1,352       4,325         Sharp County       4,588       2,447       7,035         St. Francis County       4,946       3,593       8,539         Stone County       3,160       1,959       5,119         Union County       9,172       5,391       14,563         Van Buren County       3,948       2,542       6,490         Washington County       31,541       33,872       65,413         White County       16,592       9,300       25,892         Woodruff County       1,506       1,139       2,645         Yell County       3,461       2,387       5,848         Totals       586,248       440,945       1,027,193		67,295		149,784
Scott County     2,589     1,281     3,870       Searcy County     2,288     1,278     3,566       Sebastian County     24,643     16,899     41,542       Sevier County     2,973     1,352     4,325       Sharp County     4,588     2,447     7,035       St. Francis County     4,946     3,593     8,539       Stone County     3,160     1,959     5,119       Union County     9,172     5,391     14,563       Van Buren County     3,948     2,542     6,490       Washington County     31,541     33,872     65,413       White County     16,592     9,300     25,892       Woodruff County     1,506     1,139     2,645       Yell County     3,461     2,387     5,848       Totals     586,248     440,945     1,027,193	Randolph County	3,705	2,260	5,965
Searcy County       2,288       1,278       3,566         Sebastian County       24,643       16,899       41,542         Sevier County       2,973       1,352       4,325         Sharp County       4,588       2,447       7,035         St. Francis County       4,946       3,593       8,539         Stone County       3,160       1,959       5,119         Union County       9,172       5,391       14,563         Van Buren County       3,948       2,542       6,490         Washington County       31,541       33,872       65,413         White County       16,592       9,300       25,892         Woodruff County       1,506       1,139       2,645         Yell County       3,461       2,387       5,848         Totals       586,248       440,945       1,027,193	Saline County	24,199	19,029	
Sebastian County     24,643     16,899     41,542       Sevier County     2,973     1,352     4,325       Sharp County     4,588     2,447     7,035       St. Francis County     4,946     3,593     8,539       Stone County     3,160     1,959     5,119       Union County     9,172     5,391     14,563       Van Buren County     3,948     2,542     6,490       Washington County     31,541     33,872     65,413       White County     16,592     9,300     25,892       Woodruff County     1,506     1,139     2,645       Yell County     3,461     2,387     5,848       Totals     586,248     440,945     1,027,193	Scott County	2,589	1,281	3,870
Sevier County     2,973     1,352     4,325       Sharp County     4,588     2,447     7,035       St. Francis County     4,946     3,593     8,539       Stone County     3,160     1,959     5,119       Union County     9,172     5,391     14,563       Van Buren County     3,948     2,542     6,490       Washington County     31,541     33,872     65,413       White County     16,592     9,300     25,892       Woodruff County     1,506     1,139     2,645       Yell County     3,461     2,387     5,848       Totals     586,248     440,945     1,027,193	Searcy County	2,288	1,278	3,566
Sharp County     4,588     2,447     7,035       St. Francis County     4,946     3,593     8,539       Stone County     3,160     1,959     5,119       Union County     9,172     5,391     14,563       Van Buren County     3,948     2,542     6,490       Washington County     31,541     33,872     65,413       White County     16,592     9,300     25,892       Woodruff County     1,506     1,139     2,645       Yell County     3,461     2,387     5,848       Totals     586,248     440,945     1,027,193	Sebastian County	24,643		41,542
St. Francis County     4,946     3,593     8,539       Stone County     3,160     1,959     5,119       Union County     9,172     5,391     14,563       Van Buren County     3,948     2,542     6,490       Washington County     31,541     33,872     65,413       White County     16,592     9,300     25,892       Woodruff County     1,506     1,139     2,645       Yell County     3,461     2,387     5,848       Totals     586,248     440,945     1,027,193	Sevier County	2,973		
Stone County     3,160     1,959     5,119       Union County     9,172     5,391     14,563       Van Buren County     3,948     2,542     6,490       Washington County     31,541     33,872     65,413       White County     16,592     9,300     25,892       Woodruff County     1,506     1,139     2,645       Yell County     3,461     2,387     5,848       Totals     586,248     440,945     1,027,193	Sharp County	4,588	2,447	7,035
Union County     9,172     5,391     14,563       Van Buren County     3,948     2,542     6,490       Washington County     31,541     33,872     65,413       White County     16,592     9,300     25,892       Woodruff County     1,506     1,139     2,645       Yell County     3,461     2,387     5,848       Totals     586,248     440,945     1,027,193	St. Francis County	4,946	3,593	8,539
Van Buren County     3,948     2,542     6,490       Washington County     31,541     33,872     65,413       White County     16,592     9,300     25,892       Woodruff County     1,506     1,139     2,645       Yell County     3,461     2,387     5,848       Totals     586,248     440,945     1,027,193	Stone County	3,160		5,119
Washington County     31,541     33,872     65,413       White County     16,592     9,300     25,892       Woodruff County     1,506     1,139     2,645       Yell County     3,461     2,387     5,848       Totals     586,248     440,945     1,027,193	Union County			14,563
White County     16,592     9,300     25,892       Woodruff County     1,506     1,139     2,645       Yell County     3,461     2,387     5,848       Totals     586,248     440,945     1,027,193	Van Buren County	3,948		6,490
Woodruff County     1,506     1,139     2,645       Yell County     3,461     2,387     5,848       Totals     586,248     440,945     1,027,193				
Yell County 3,461 2,387 5,848 Totals 586,248 440,945 1,027,193	White County	16,592	9,300	25,892
Totals 586,248 440,945 1,027,193			1,139	2,645
Totals 586,248 440,945 1,027,193	Yell County			
	Percentage			

Referred Question 1

	QUUSIIOII		
	For	Against	Grand Totals
Arkansas County	4,042	2,307	6,349
Ashley County	4,966	3,045	8,011
Baxter County	10,586	7,216	17,802
Benton County	45,926	20,683	66,609
Boone County	7,334	5,909	13,243
Bradley County	2,295	1,453	3,748
Calhoun County	1,284	761	2,045
Carroll County	5,746	3,803	9,549
Chicot County	3,353	1,610	4,963
Clark County	6,076	2,322	8,398
Clay County	3,325	1,564	4,889
Cleburne County	5,696	4,738	10,434
Cleveland County	2,041	1,242	3,283
Columbia County	5,036	2,236	7,272
Conway County	4,799	2,731	7,530
Craighead County	20,355	6,907	27,262
Crawford County	11,545	7,116	18,661
Crittenden County	11,188	4,640	15,828
Cross County	4,282	2,151	6,433
Dallas County	1,982	1,029	3,011
Desha County	2,998	1,108	4,106
Drew County	4,286	1,949	6,235
Faulkner County	25,576	10,986	36,562
Franklin County	3,663	2,340	6,003
Fulton County	2,224	2,031	4,255
Garland County	25,118	13,030	38,148
Grant County	4,247	2,123	6,370
Greene County	8,136	4,029	12,165
Hempstead County	4,414	2,312	6,726
Hot Spring County	7,150	3,902	11,052
Howard County	3,023	1,366	4,389
Independence County	7,377	3,787	11,164
Izard County	2,834	1,922	4,756
Jackson County	3,266	1,815	5,081
Jefferson County	17,489	9,080	26,569
Johnson County	4,899	2,762	7,661
Lafayette County	1,784	941	2,725

OSCII Bonds

	ruf	Ayaınst	Grand Totals
Lawrence County	3,526	1.852	5,378
Lee County	2,042	1,150	3,192
Lincoln County	2,651	1.287	3,938
Little River County	3,043	1,598	4,641
Logan County	4,466	2,892	7,358
Lonoke County	14,444	7,277	21,721
Madison County	3,135	2,500	5,635
Marion County	3,818	2,431	6,249
Viller County	8,965	4,385	13,350
Mississippi County	8,079	4,310	12,389
Monroe County	1,858	1,400	3,258
Montgomery County	1,985	1,384	3,369
Nevada County	2,178	1,155	3,333
Newton County	1,686	1,762	3,448
Duachita County	5,654	3,231	8,885
Perry County	2,273	1,591	3,864
Phillips County	4,709	3,107	7,816
Pike County	2,313	1,292	3,605
Poinsett County	4,730	2,524	7,254
Polk County	4,086	2,757	6,843
Pope County	13,393	6,847	20,240
Prairie County	2,019	1,114	3,133
Pulaski County	95,059	44,008	139,067
Randolph County	3,698	1,901	5,599
Saline County	24,851	15,514	40,365
Scott County	2,146	1,572	3,718
Searcy County	1,855	1,392	3,247
Sebastian County	24,120	15,360	39,480
Sevier County	2,739	1,342	4,081
Sharp County	4,049	2,454	6,503
St. Francis County	5,427	2,692	8,119
Stone County	2,622	2,107	4,729
Jnion County	8,671	4,768	13,439
/an Buren County	3,747	2,431	6,178
Vashington County	40,029	19,462	59,491
White County	16,001	7,890	23,891
Woodruff County	1,649	917	2,566
Yell County	3,710	1,905	5,615
Totals	631,767	332,507	964,274
Percentage	<b>65.52</b> %	34.48%	

# General Election Turnout History

Year	Voter Turnout	Registered Voters*	Total Turnout	Major Race
1972	68.95%	939,871	648,069	G/P
1974	54.76%	996,985	545,947	G
1976	71.23%	1,020,533	726,963	G/P
1978	51.01%	1,047,453	534,299	G
1980	77.92%	1,076,654	838,926	G/P
1982	70.73%	1,116,082	789,351	G
1984	76.45%	1,159,588	886,548	G/P
1986+	56.66%	1,227,575	695,487	G
1988	68.81%	1,203,016	827,738	Р
1990	57.14%	1,218,525	696,310	G
1992	72.13%	1,317,944	950,683	Р
1994	56.44%	1,274,885	719,550	G
1996	64.57%	1,369,459	884,262	Р
1998	47.98%	1,471,413	706,011	G
2000	59.34%	1,553,356	921,781	Р
2002	50.70%	1,589,207	805,696	G
2004	62.62%	1,684,684	1,054,945	Р
2006	47.96%	1,615,271	774,680	G
2008	64.52%	1,684,240	1,086,617	Р

<sup>\*</sup>Election Day data as reported by counties

G=Gubernatorial P=Presidential

<sup>+</sup>Terms for constitutional officers changed from two to four years.

## Voter Registration 2008

In addition to the requirements of the Help America Vote Act (HAVA) of 2002, voter registration is governed by another reform effort, the National Voter Registration Act (NVRA) of 1993.

Implemented in Arkansas in 1996, NVRA is more commonly known as the Motor Voter Law because it expanded voter registration beyond the courthouse into other agencies that serve the public, such as driver's license offices.

In 2007 and 2008, the Secretary of State's office worked with state agencies and their local offices to train staff on the voter registration requirements of NVRA. Trainers visited 300 public agencies such as libraries, Department of Human Services offices and motor vehicle registration centers to instruct employees on providing voter registration applications to patrons and visitors as required under the act. This effort helps ensure that under-served populations are afforded the opportunity to make their voices heard.

VOTER REGISTRATION IN ARKANSAS				
Year	% of Registered Voters*	Registered Voters*	<b>Arkansas Voting Age Population</b>	
1996	74.41%	1,393,662	1,873,000	
1998	79.72%	1,482,811	1,860,127	
2000	80.79%	1,563,796	1,935,648	
2002	80.97%	1,587,098	1,960,000	
2004	81.57%	1,707,167	2,092,890	
2006	77.96%	1,640,002	2,103,532	
2008	78.28%	1,685,340	2,152,909**	

<sup>\*</sup>Year-End Data From State Voter Registration Database

<sup>\*\*</sup> As reported in the Federal Register, FR Doc E9-1687

### Voter Application Sources 2008

#### **VOTER APPLICATION SOURCES 2008**

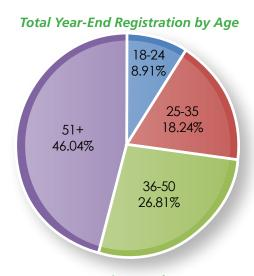
SOURCE	TOTAL
School For The Blind	1
Spinal Cord Commission	1
Division Of Services For The Blind	3
Department of Finance & Administration	12
School For The Deaf	12
Developmental Disabilities Services	16
Library For The Blind	33
State Library	45
National Guard	52
Job Corp	72
Rehabilitation Services	99
Medicaid	108
Armed Forces Recruitment Offices	155
Division Of Children & Family Services	169
Women Infants & Children	175
Aid To Families with Dependent Children	181
Children & Medical Services	286
Food Stamp Program	494
Public Libraries	1,286
Other	1,485
Department of Motor Vehicles (without license)	2,358
Mail In (with ID)	9,049
Voter Registration Drives	9,637
Department of Motor Vehicles (with License)	28,952
Mail In (without ID)	63,350
County Clerk Walk-Ins	79,321
*State Total	197,352

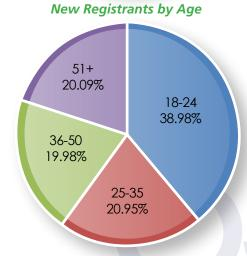
<sup>\*</sup> Includes new voter applications as well as address/name changes, etc., for existing voters

### Voter Demographics

Total Voters Year-End	1,685,340
Arkansas Voting Age Population	2,152,909
Aikansas voinig Age ropulation	2,132,909
Total New Voters Added 2008	141,401
Total Voters Removed 2008	36,854
Total Active Voters Year End 2008	1,397,940
Total Inactive Voters Yearn End 2008	287,413
Total Year-End Registration by Age	
18-24	150,226
25-35	307,432
36-50	451,822
51+	775,860
New Desistrents by Ass	
New Registrants by Age 18-24	EE 106
25-35	55,126 29,622
36-50	28,251
51+	28,402
	20, 102
Party Affiliation, All Registrants*	
Democrat	70,047
Republican	52,646
Green Party	46
Optional	1,562,601
Party Affiliation, New Registrants*	
Democrat	7,698
Republican	5,569
Green Party	19
Optional	128,115

<sup>\*</sup>Voters are not required to designate a party when registering





New Voter Registrations

County	18 to 24 yrs old	25 to 35 yrs old	36 to 50 yrs old	51+ yrs old	Totals
Arkansas	292	174	160	137	763
Ashley	331	196	248	182	957
Baxter	662	421	577	1,173	2,833
Benton	3,334	2,881	2,909	2,382	11,506
Boone	762	441	405	558	2,166
Bradley	175	81	87	85	428
Calhoun	65	19	36	16	136
Carroll	363	196	275	574	1,408
Chicot	235	116	99	142	592
Clark	1,066	244	220	206	1,736
Clay	218	127	116	143	604
Cleburne	325	127	155	269	876
Cleveland	122	57	68	46	293
Columbia	486	163	164	162	975
Conway	378	121	135	113	747
Craighead	2,073	1,237	866	728	4,904
Crawford	875	527	551	520	2,473
Crittenden	1,216	754	736	596	3,302
Cross	414	192	197	164	967
Dallas	114	50	47	46	257
Desha	236	102	102	88	528
Drew	460	206	178	162	1,006
Faulkner	3,479	1,412	1,072	932	6,895
Franklin	276	89	95	127	587
Fulton	182	97	160	271	710
Garland	1,505	645	710	1,247	4,107
Grant	275	150	143	114	682
Greene	550	287	296	296	1,429
Hempstead	344	180	179	192	895
Hot Spring	439	201	231	289	1,160
Howard	198	91	116	114	519
Independence	455	224	251	238	1,168
Izard	162	115	149	314	740
Jackson	227	123	148	125	623
Jefferson	2,130	784	848	773	4,535
Johnson	389	199	225	281	1,094

County	18 to 24 yrs old	25 to 35 yrs old	36 to 50 yrs old	51+ yrs old	Totals
Lafayette	82	25	37	59	203
Lawrence	215	93	89	110	507
Lee	202	77	94	100	473
Lincoln	182	74	85	77	418
Little River	219	121	106	124	570
Logan	341	129	150	176	796
Lonoke	1,102	743	706	495	3,046
Madison	242	100	140	148	630
Marion	227	123	220	382	952
Miller	625	504	452	511	2,092
Mississippi	810	451	391	368	2,020
Monroe	136	69	56	94	355
Montgomery	90	45	67	122	324
Nevada	128	77	94	72	371
Newton	115	59	62	138	374
Ouachita	494	241	272	254	1,261
Perry	160	96	90	85	431
Phillips	581	224	218	221	1,244
Pike	120	66	61	79	326
Poinsett	342	169	194	187	892
Polk	235	97	129	233	694
Pope	1,189	540	471	433	2,633
Prairie	113	49	48	50	260
Pulaski	9,503	5,937	4,927	3,878	24,245
Randolph	290	156	171	213	830
Saline	1,699	964	954	975	4,592
Scott	172	95	92	119	478
Searcy	185	84	91	139	499
Sebastian	1,896	1,018	1,073	914	4,901
Sevier	188	156	154	156	654
Sharp	287	177	242	405	1,111
St. Francis	556	192	198	187	1,133
Stone	143	98	104	248	593
Union	766	428	493	455	2,142
Van Buren	176	91	120	242	629
Washington	4,421	2,286	1,735	1,442	9,884
White	1,734	581	561	523	3,399
Woodruff	103	28	29	45	205
Yell	244	130	121	138	633
Total:	55,126	29,622	28,251	28,402	141,401
			<del></del>		

**Total Registered Voters** 

Age	18 to 24	25 to 44	45 to 64	65 to 84	85+	Year-End Registration
Arkansas	760	3,604	4,496	2,397	511	11,768
Ashley	859	3,965	4,818	2,673	382	12,697
Baxter	1,916	6,540	10,445	9,609	1,434	29,944
Benton	8,182	39,005	36,427	20,145	2,968	106,727
Boone	1,661	6,385	8,126	5,129	769	22,070
Bradley	426	1,721	2,165	1,397	217	5,926
Calhoun	272	1,069	1,414	778	150	3,683
Carroll	851	3,342	6,023	3,786	498	14,500
Chicot	654	2,433	2,799	1,673	295	7,854
Clark	2,429	3,470	3,926	2,322	340	12,487
Clay	697	3,333	3,843	2,525	465	10,863
Cleburne	1,372	4,508	6,495	5,009	700	18,084
Cleveland	387	1,713	1,935	1,074	131	5,240
Columbia	1,471	6,050	5,761	2,993	546	16,821
Conway	1,123	3,710	4,697	2,625	421	12,576
Craighead	4,710	20,955	17,979	8,418	1,516	53,578
Crawford	2,439	9,741	11,121	5,384	632	29,317
Crittenden	3,092	11,780	10,871	4,338	665	30,746
Cross	925	3,975	4,359	2,071	367	11,697
Dallas	384	1,555	2,058	1,113	212	5,322
Desha	828	2,870	3,171	1,564	318	8,751
Drew	1,030	3,875	3,937	1,974	349	11,165
Faulkner	8,356	24,235	20,994	8,499	1,267	63,351
Franklin	948	3,041	3,641	2,102	349	10,081
Fulton	473	1,855	2,846	2,116	336	7,626
Garland	5,607	21,235	25,285	17,780	3,288	73,195
Grant	736	3,490	3,991	1,865	231	10,313
Greene	1,889	7,296	7,784	4,279	633	21,881
Hempstead	913	3,319	4,076	2,312	378	10,998
Hot Spring	1,498	6,033	7,193	3,939	649	19,312
Howard	598	2,425	2,697	1,447	288	7,455
Independence	1,465	5,265	6,854	3,783	493	17,860
Izard	395	1,789	2,794	2,451	442	7,871
Jackson	632	2,683	3,412	2,131	363	9,221
Jefferson	5,695	17,768	17,558	7,965	1,528	50,514
Johnson	1,037	4,219	4,612	2,748	502	13,118
	,		,-	, -		-, -

	18 to 24	25 to 44	45 to 64	65 to 84	85+	Year-End Registration
l ofountto	303	1 155	1 505	1 041	180	4.274
Lafayette		1,155	1,595	1,041		,
Lawrence	751	3,423	3,603	2,258	380	10,415
Lee	545	1,768	2,168	1,217	234	5,932
Lincoln	536	2,318	2,476	1,334	229	6,893
Little River	535	2,532	3,068	1,778	283	8,196
Logan	870	3,678	4,689	2,822	469	12,528
Lonoke	3,340	13,778	13,332	5,351	603	36,404
Madison	702	2,572	3,486	1,758	222	8,740
Marion	583	2,334	4,341	3,202	391	10,851
Miller	1,457	8,292	9,185	4,673	1,057	24,664
Mississippi	2,178	7,819	8,589	4,235	638	23,459
Monroe	442	1,548	1,994	1,204	193	5,381
Montgomery	327	1,384	2,056	1,511	148	5,426
Nevada	353	1,801	2,199	1,206	208	5,767
Newton	398	1,581	2,351	1,261	164	5,755
Ouachita	1,614	6,540	7,755	3,878	811	20,598
Perry	520	2,171	2,499	1,355	177	6,722
Phillips	1,594	5,727	5,591	2,910	610	16,432
Pike	516	1,671	2,131	1,338	218	5,874
Poinsett	1,093	4,461	4,782	2,657	330	13,323
Polk	935	3,323	4,497	2,887	377	12,019
Pope	3,286	10,650	11,671	5,831	869	32,307
Prairie	327	1,344	1,816	1,165	156	4,808
Pulaski	22,251	89,786	85,697	34,164	5,955	237,853
Randolph	1,099	3,044	3,649	2,291	333	10,416
Saline	4,777	22,218	22,778	12,530	1,239	63,542
Scott	532	1,783	2,274	1,503	201	6,293
Searcy	400	1,421	2,093	1,250	202	5,366
Sebastian	6,696	21,558	23,667	11,427	1,898	65,246
Sevier	498	2,183	2,428	1,443	219	6,771
Sharp	741	2,967	4,048	3,546	585	11,887
St. Francis	1,593	6,532	6,592	3,095	769	18,581
Stone	488	2,016	3,130	2,233	230	8,097
Union	2,187	10,118	11,337	5,467	1,385	30,494
Van Buren	552	2,418	3,761	2,991	517	10,239
Washington	12,728	39,968	31,852	13,460	2,165	100,173
White	4,754	15,103	15,231	8,349	1,502	44,939
Woodruff	317	1,347	1,839	976	178	4,657
Yell	698	2,585	3,509	2,237	377	9,406
			<u> </u>			
Totals:	150,226	567,169	600,362	316,248	51,335	1,685,340

# Arkansas Voter Registration under NVRA

	Registered Voters 12/31/96	Registered Voters 12/31/98	Registered Voters 12/31/00	Registered Voters 12/31/02	Registered Voters 12/31/04	Registered Voters 12/31/06	Registered Voters 12/31/08	% Change 2006-2008	% Change 1996-2008
TOTALS	1,393,662	1,482,811	1,563,796	1,587,098	1,707,167	1,640,002	1,685,340	3%	17%
Arkansas	10,777	11,263	11,410	11,919	12,200	11,857	11,768	-1%	8%
Ashley	14,014	14,530	14,522	13,236	13,957	12,913	12,697	-2%	-10%
Baxter	23,555	24,864	25,963	23,958	27,341	28,004	29,944	6%	21%
Benton	67,803	73,729	79,334	80,932	97,501	96,451	106,727	10%	36%
Boone	19,646	20,784	22,105	22,663	22,205	22,358	22,070	-1%	11%
Bradley	6,348	6,468	6,674	6,546	6,588	6,235	5,926	-5%	-7%
Calhoun	3,710	3,743	3,860	3,952	3,967	3,800	3,683	-3%	-1%
Carroll	12,449	13,437	13,798	13,921	14,947	14,450	14,500	0%	14%
Chicot	7,985	8,168	8,308	8,120	8,173	7,992	7,854	-2%	-2%
Clark	12,410	13,274	14,043	12,751	13,417	12,475	12,487	0%	1%
Clay	9,417	10,002	10,284	10,472	10,842	10,730	10,863	1%	13%
Cleburne	13,698	14,918	15,982	14,983	16,914	17,663	18,084	2%	24%
Cleveland	4,726	5,008	5,134	5,161	5,466	5,465	5,240	-4%	10%
Columbia	13,876	14,770	15,885	16,285	17,222	16,925	16,821	-1%	18%
Conway	12,224	12,362	12,829	13,338	13,384	13,610	12,576	-8%	3%
Craighead	37,594	40,504	43,610	45,808	52,769	51,341	53,578	4%	30%
Crawford	23,234	25,136	27,646	23,555	27,137	27,801	29,317	5%	21%
Crittenden	24,780	26,930	26,582	29,502	30,899	29,563	30,746	4%	19%
Cross	9,729	10,368	10,834	10,720	12,188	11,651	11,697	0%	17%
Dallas	6,249	6,040	6,061	5,973	5,721	5,390	5,322	-1%	-17%
Desha	7,801	8,284	8,959	9,808	9,857	9,722	8,751	-11%	11%
Drew	9,395	9,874	10,537	9,807	10,562	10,407	11,165	7%	16%
Faulkner	39,785	44,498	44,903	48,616	59,509	59,954	63,351	5%	37%
Franklin	8,969	9,480	9,709	10,247	9,953	10,357	10,081	-3%	11%
Fulton	7,010	7,379	7,922	7,122	7,953	7,212	7,626	5%	8%
Garland	54,598	58,602	62,559	64,810	70,619	69,989	73,195	4%	25%
Grant	8,207	8,663	9,349	9,781	9,958	9,994	10,313	3%	20%
Greene	18,815	20,467	22,198	23,331	24,177	20,691	21,881	5%	14%
Hempstead	12,015	12,436	12,640	11,734	10,022	10,334	10,998	6%	-9%
Hot Spring	16,579	17,216	18,362	19,324	20,077	18,693	19,312	3%	14%
Howard	6,997	7,221	7,420	6,896	7,589	7,392	7,455	1%	6%
Independence	18,023	18,271	19,820	17,616	21,297	20,724	17,860	-16%	-1%
Izard	7,687	8,143	8,044	8,019	9,127	7,359	7,871	7%	2%
Jackson	10,357	10,843	11,054	10,349	10,027	9,632	9,221	-4%	-12%

	Registered Voters 12/31/96	Registered Voters 12/31/98	Registered Voters 12/31/00	Registered Voters 12/31/02	Registered Voters 12/31/04	Registered Voters 12/31/06	Registered Voters 12/31/08	% Change 2006-2008	% Change 1996-2008
	12/01/30	12/01/30	12/01/00	12/01/02	12/01/04	12/01/00	12/01/00		
Jefferson	44,067	45,205	48,944	52,441	57,287	49,270	50,514	2%	13%
Johnson	7,648	11,424	12,327	12,816	13,816	13,859	13,118	-6%	42%
Lafayette	5,324	5,451	5,521	4,996	4,655	4,306	4,274	-1%	-25%
Lawrence	9,646	10,064	10,402	10,007	10,578	10,306	10,415	1%	7%
Lee	7,167	7,438	7,428	7,587	6,501	6,132	5,932	-3%	-21%
Lincoln	6,374	6,740	6,989	6,402	7,095	6,840	6,893	1%	8%
Little River	8,179	8,360	8,939	8,144	8,424	7,905	8,196	4%	0%
Logan	12,591	13,207	13,451	12,608	13,423	13,193	12,528	-5%	-1%
Lonoke	24,189	26,636	28,818	30,966	33,281	32,571	36,404	11%	34%
Madison	7,647	8,698	9,150	7,842	8,584	8,474	8,740	3%	13%
Marion	9,006	9,568	10,495	8,952	10,083	10,606	10,851	2%	17%
Miller	18,373	20,013	20,934	20,895	23,447	23,411	24,664	5%	26%
Mississippi	25,159	25,610	26,410	23,853	23,668	23,272	23,459	1%	-7%
Monroe	5,637	5,872	6,001	5,664	5,954	5,700	5,381	-6%	-5%
Montgomery	5,513	5,661	5,821	4,903	5,386	5,203	5,426	4%	-2%
Nevada	5,978	6,142	6,248	6,130	6,185	5,950	5,767	-3%	-4%
Newton	5,888	6,095	6,476	6,685	7,238	5,707	5,755	1%	-2%
Ouachita	18,803	19,944	20,718	21,077	22,058	20,258	20,598	2%	9%
Perry	6,243	6,546	6,792	6,147	6,399	6,553	6,722	3%	7%
Phillips	15,791	17,184	19,017	18,225	19,294	19,096	16,432	-16%	4%
Pike	5,854	6,309	6,274	6,072	6,377	5,720	5,874	3%	0%
Poinsett	12,258	13,080	13,536	14,140	14,308	13,445	13,323	-1%	8%
Polk	10,516	11,311	11,655	10,264	11,053	11,771	12,019	2%	13%
Pope	28,984	30,624	31,919	32,752	35,587	30,811	32,307	5%	10%
Prairie	5,486	5,604	5,619	5,350	4,976	4,786	4,808	0%	-14%
Pulaski	209,126	217,466	229,517	247,136	263,409	240,068	237,853	-1%	12%
Randolph	8,823	9,643	10,268	9,901	10,552	10,424	10,416	0%	15%
Saline	44,118	47,033	50,854	53,528	59,953	58,678	63,542	8%	31%
Scott	7,691	7,644	7,576	7,178	5,875	6,141	6,293	2%	-22%
Searcy	5,681	6,153	6,557	6,593	6,843	6,673	5,366	-24%	-6%
Sebastian	53,376	62,081	64,969	68,641	65,096	62,503	65,246	4%	18%
Sevier	6,738	6,983	7,126	7,119	6,849	6,608	6,771	2%	0%
Sharp	10,840	11,210	11,637	11,698	11,286	10,645	11,887	10%	9%
St. Francis	15,598	16,825	17,566	17,781	19,066	19,107	18,581	-3%	16%
Stone	7,183	7,627	7,922	8,370	8,825	7,769	8,097	4%	11%
Union	24,296	25,003	26,390	28,105	30,631	29,953	30,494	2%	20%
Van Buren	10,025	10,519	11,132	12,014	12,823	10,091	10,239	1%	2%
Washington	70,096	74,309	79,349	79,880	89,385	88,850	100,173	11%	30%
White	32,253	34,209	38,854	38,178	42,475	43,566	44,939	3%	28%
Woodruff	4,816	4,808	5,180	5,198	4,880	4,841	4,657	-4%	-3%
Yell	10,219	10,837	10,675	9,605	9,997	9,806	9,406	-4%	-9%

# Voters by Congressional District

# U.S. Congress/District 1

County	Voters
Arkansas	11,768
Baxter	29,944
Clay	10,863
Cleburne	18,084
Craighead	53,578
Crittenden	30,746
Cross	11,697
Fulton	7,626
Greene	21,881
Independence	17,860
Izard	7,871
Jackson	9,221
Lawrence	10,415
Lee	5,932
Lonoke	36,404
Mississippi	23,459
Monroe	5,381
Phillips	16,432
Poinsett	13,323
Prairie	4,808
Randolph	10,416
Searcy	5,366
Sharp	11,887
St. Francis	18,581
Stone	8,097
Woodruff	4,657

Total:	406,29

# U.S. Congress/District 2

County	Voters
Conway	12,576
Faulkner	63,351
Perry	6,722
Pulaski	237,853
Saline	63,542
Van Buren	10,239
White	44,939
Yell	9,406

Total: 448.628

# U.S. Congress/District 3

County	Voters
Benton	106,727
Boone	22,070
Carroll	14,500
Crawford	29,317
Franklin	10,081
Johnson	13,118
Madison	8,740
Marion	10,851
Newton	5,755
Pope	32,307
Sebastian	65,246
Washington	100,173

Total: 418,885

**Statewide Total: 1,685,340** 

# U.S. Congress/District 4

County	Voters
Ashley	12,697
Bradley	5,926
Calhoun	3,683
Chicot	7,854
Clark	12,487
Cleveland	5,240
Columbia	16,821
Dallas	5,322
Desha	8,751
Drew	11,165
Garland	73,195
Grant	10,313
Hempstead	10,998
Hot Spring	19,312
Howard	7,455
Jefferson	50,514
Lafayette	4,274
Lincoln	6,893
Little River	8,196
Logan	12,528
Miller	24,664
Montgomery	5,426
Nevada	5,767
Ouachita	20,598
Pike	5,874
Polk	12,019
Scott	6,293
Sevier	6,771
Union	30,494

Total: 411,530

#### **Arkansas**

Cathy Orman 101 Court Square Dewitt, AR 72042 870-946-4349 Fax: 870-946-4349 arcoclerkcathy@centurytel.net

#### Ashley

Regina Kersten 205 East Jefferson Hamburg, AR 71646 870-853-2020 Fax: 870-853-2082 ashleycoclerk@sbcglobal.net

#### **Baxter**

Rhonda Porter #1 East 7th, Suite 103 Mountain Home, AR 72653 870-425-3475 Fax: 870-424-5105 baxterclerk@centurytel.net

#### Benton

Tena O'Brien 215 East Central Avenue Bentonville, AR 72712 479-271-1013 Fax: 479-271-1019 tobrien@co.benton.ar.us

#### **Boone**

Crystal Graddy 100 North Main, Suite 201 Harrison, AR 72601 870-741-8428 Fax: 870-741-9724 crystalbooneclerk@windstream.net

### Bradley

Karen Belin 101 East Cedar Warren, AR 71671 870-226-3464 Fax: 870-226-8404 bradleyclerk@arkansasclerks.com

#### Calhoun

Alma Davis 309 West Main Hampton, AR 71744 870-798-2517 Fax: 870-798-2428 hogskinholidays@hotmail.com

#### Carroll

Jamie Correia 210 West Church Berryville, AR 72616 870-423-2022 Fax: 870-423-7400 jcorreia@hbeark.com

#### Chicot

Pam Donaldson 108 Main St. Lake Village, AR 71653 870-265-8000 Fax: 870-265-8006 chicotclerk@arkansasclerks.com

#### Clark

Rhonda Cole 401 Clay St. Arkadelphia, AR 71923 870-246-4491 Fax: 870-246-6505 rhonda@clarkcountyarkansas.com

#### Clay

Patricia Poole 151 South 2nd Ave. Piggott, AR 72454 870-598-2813 Fax: 870-598-2813 clay123@centurytel.net

#### Cleburne

Dana Guffey 301 West Main St Heber Springs, AR 72543 501-362-4620 Fax: 501-362-4622 dguffey@suddenlinkmail.com

#### Cleveland

Sharon Gray 20 Magnolia St. Rison, AR 71665 870-325-6521 *Fax*: 870-325-6144 skgray5@yahoo.com

#### Columbia

Sherry L. Bell
One Court Square, Suite 1
Magnolia, AR 71753
870-235-3774 Fax: 870-235-3773
countyclerk@countyofcolumbia.net

### Conway

Debbie Hartman 117 South Moose Morrilton, AR 72110 501-354-9621 Fax: 501-354-9610 dhartman@conwaycounty.org

#### Craighead

Nancy Nelms 511 Souht Main, Room 202 Jonesboro, AR 72401 870-933-4520 Fax: 870-933-4514 nancy@craigheadcounty.org

#### Crawford

Teresa Armer 300 Main St., Room 7 Van Buren, AR 72956 479-474-1312 Fax: 479-471-3236 tarmer@crawford-county.org

#### Crittenden

Ruth Trent 100 Court Marion, AR 72364 870-739-4434 Fax: 870-739-3072 crittendenclerk@arkansasclerks.com

#### Cross

Peggy Jones 1016 East Languille St Wynne, AR 72396 870-238-5735 Fax: 870-238-5739 crossclerk@arkansasclerks.com

#### Dallas

Susie Williams 206 West 3rd Fordyce, AR 71742 870-352-2307 Fax: 870-352-7179 susie09co\_cir@windstream.net

#### Desha

Beth McMahan 608 Robert S. Moore Arkansas City, AR 71630 870-877-2323 Fax: 870-877-3413 countyclerk@deshacounty.org

#### Drew

Lyna Gulledge 210 South Main Monticello, AR 71655 870-460-6260 Fax: 870-460-6246 drewclerk@arkansasclerks.com

#### Faulkner

Melinda Reynolds 801 Locust St. Conway, AR 72034 501-450-4909 Fax: 501-450-4938 melinda.reynolds@faulknercounty.org

#### Franklin

Sharon Needham 211 West Commercial Ozark, AR 72949 479-667-3607 Fax: 479-667-3611 franklin037@yahoo.com

#### **Fulton**

Vickie Bishop 123 South Main St. Salem, AR 72576 870-895-3310 Fax: 870-895-3383 vickiefcclerk@centurytel.net

#### Garland

Tammy Lambert 501 Ouachita, Room 103 Hot Springs, AR 71901 501-622-3610 Fax: 501-624-0665 tlambert@garlandcounty.org

#### Grant

Carol Ewing 101 West Center, Room 106 Sheridan, AR 72150 870-942-2631 Fax: 870-942-3564 acclerk@seark.net

#### Greene

Linda Heritage
320 West Court Street, Room 102
Paragould, AR 72450
870-239-6311 Fax: 870-239-6320
areeneclerk@arkansasclerks.com

### **Hempstead**

Sandra Rodgers 400 South Washington Hope, AR 71801 870-777-2241 Fax: 870-777-7829 bitojava@yahoo.com

# **Hot Spring**

Sandy Boyette 210 Locust St. Malvern, AR 72104 501-332-2291 Fax: 501-332-2221 sboyette@hotspringcounty.org

#### Howard

Janice Huffman
421 North Main St., Room 10
Nashville, AR 71852
870-845-7502 Fax: 870-845-7505
howardclerk@arkansasclerks.com

#### Independence

Karen Wooldridge 192 East Main Batesville, AR 72501 870-793-8828 Fax: 870-793-8831 kwooldridge72521@yahoo.com

#### Izard

Rhonda Halbrook 500 Main St Melbourne, AR 72556 870-368-4316 Fax: 870-368-4748 izardclerk@arkansasclerks.com

#### Jackson

Dottie Calhoun 208 Main St Newport, AR 72112 870-523-7420 Fax: 870-523-7406 tweetybird 72112@yahoo.com

#### Jefferson

Patricia Johnson 101 West Barraque Pine Bluff, AR 71601 870-541-5322 Fax: 870-541-5324 pjohnsonajcclerk@sbcglobal.net

#### Johnson

Michelle Frost 215 West Main St. Clarksville, AR 72830 479-754-3967 Fax: 479-754-2866 johnsonclerk@arkansasclerks.com

#### Lafayette

Regenia Morton 3rd and Spruce St. Lewisville, AR 71845 870-921-4633 Fax: 870-921-4505 lafayetteclerk@arkansasclerks.com

#### Lawrence

Tina Stowers 315 West Main St Walnut Ridge, AR 72476 870-886-1111 Fax: 870-886-1122 lawrence clerk@arkansasclerks.com

#### Lee

Pat Wilson 15 East Chestnut Street, Room 4 Marianna, AR 72360 870-295-7715 Fax: 870-295-7783 patriciawilson1@att.net

#### Lincoln

Katherine Lawson 300 South Drew St. Star City, AR 71667 870-628-5114 Fax: 870-628-5794 lincolnclerk@arkansasclerks.com

#### Little River

Deanna Sivley 351 North 2nd St. Ashdown, AR 71822 870-898-7208 Fax: 870-898-2862 littleriverclerk@arkansasclerks.com

#### Logan

Peggy Fitzjurls #25 Courthouse Paris, AR 72855 479-963-2618 Fax: 479-963-9017 countyclerkofc@centurytel.net

#### Lonoke

Dawn Porterfield 301 North Center St Lonoke, AR 72176 501-676-3020 Fax: 501-676-3431 countyclerk.dawn@yahoo.com

#### Madison

Faron Ledbetter
201 West Main St., Suite 202
Huntsville, AR 72740
479-738-2747 Fax: 479-738-2735
madisonclerk@arkansasclerks.com

#### Marion

Dee Carleton 300 East Old Main Yellville, AR 72687 870-449-6226 Fax: 870-449-4797 clerkmarioncounty@yahoo.com

#### Miller

Ann Nicholas
400 Laurel St.
Texarkana, AR 71854
870-774-1501 Fax: 870-773-4090
millerclerk@arkansasclerks.com

# Mississippi

Lib Shippen
200 West Walnut St
Blytheville, AR 72315
870-762-2411 Fax: 870-838-7784
mississippiclerk@arkansasclerks.com

#### Monroe

Janet Tweedle
123 Madison Street
Clarendon, AR 72029
870-747-3632 Fax: 870-747-5961
monroeclerk@arkansasclerks.com

### Montgomery

Debbie Baxter 105 Hwy 270 East Mount Ida, AR 71957 870-867-3521 Fax: 870-867-2177 montgomeryclerk@arkansasclerks.com

#### Nevada

Julie Oliver 215 East 2nd St. Prescott, AR 71857 870-887-2710 Fax: 870-887-5795 julie\_stockton@email.com

#### Newton

Donnie Davis 100 East Court St Jasper, AR 72641 870-446-5125 Fax: 870-446-5755 newtonclerk@arkansasclerks.com

#### **Ouachita**

Britt Williford 145 Jefferson St. Camden, AR 71701 870-837-2220 Fax: 870-837-2217 coclerk@cablelvnx.com

#### Perry

Barbara Lovell 310 West Main St. Perryville, AR 72126 501-889-5126 Fax: 501-889-5759 perryclerk@arkansasclerks.com

#### **Phillips**

Linda White 620 Cherry St., Suite 202 Helena, AR 72342 870-338-5505 Fax: 870-338-5509 phillipsclerk@arkansasclerks.com

#### Pike

Sandy Campbell 112 North Washington, Suite A Murfreesboro, AR 71958 870-285-2743 Fax: 870-285-3900 pikeclerk@arkansasclerks.com

#### **Poinsett**

Fonda Condra 401 Market St. Harrisburg, AR 72432 870-578-4412 Fax: 870-578-2441 arseat63@pcsii.Com

#### Polk

Terri Harrison 507 Church Ave Mena, AR 71953 479-394-8123 Fax: 479-394-8115 polkcountyclerk@yahoo.com

#### Pope

Laura McGuire 102 West Main St., Suite 6 Russellville, AR 72801 479-968-6064 Fax: 479-967-2291 popeclerk@suddenlinkmail.com

#### Prairie

Janell Taylor 200 Courthouse Square, Suite 104 Des Arc, AR 72040 870-256-4434 Fax: 870-256-4434 prairieclerk@arkansasclerks.com

#### Pulaski

Pat O'Brien 401 West Markham St, Suite 100 Little Rock, AR 72201 501-340-8500 Fax: 501-340-8340 pobrien@pulaskiclerk.com

# Randolph

Janis Mock 101 East Broadway Pocahontas, AR 72455 870-892-5822 Fax: 870-892-5829 rcoclerk@suddelinkmail.com

#### Saline

Freddy Burton 215 North Main Benton, AR 72015 501-303-5630 Fax: 501-776-2412 fburton@salinecounty.org

#### Scott

Sandra Staggs 190 West 1st St. Waldron, AR 72958 479-637-2642 Fax: 479-637-0124 scottcountyclerk@yahoo.com

## Searcy

Wesley Smith
200 South Hwy 27
Marshall, AR 72650
870-448-3807 Fax: 870-448-5005
searcyclerk@arkansasclerks.com

# Sebastian

Doris Tate 35 South 6th St., Room 102 Fort Smith, AR 72901 479-782-5065 Fax: 479-784-1567 dtate@co.sebastian.ar.us

#### Sevier

Sandra Dunn 115 North 3rd St., Room 102 De Queen, AR 71832 870-642-2852 Fax: 870-642-3896 sevierclerk@arkansasclerks.com

#### Sharp

Tommy Estes 718 Ash Flatt Dr. Ash Flat, AR 72513 870-994-7361 Fax: 870-994-7712 sharpclerk@arkansasclerks.com

#### St. Francis

Elizabeth Smith 313 South Izard, Suite 2 Forrest City, AR 72335 870-261-1725 Fax: 870-630-1210 elizabethsfcclk@cablelynx.com

#### Stone

Donna Wilson 107 West Main, Suite D Mountain View, AR 72560 870-269-5550 Fax: 870-269-9058 djwilson@mvtel.net

#### Union

Shannon Phillips 101 North Washington, Suite 102 El Dorado, AR 71730 870-864-1910 Fax: 870-864-1927 unionclerk@arkansasclerks.com

#### Van Buren

Ester Bass 273 Main St., Suite 2 Clinton, AR 72031 501-745-4140 Fax: 501-745-7400 vbcclerk@clintoncable.net

### Washington

Karen Combs Pritchard 280 North College, Suite 300 Fayetteville, AR 72701 479-444-1711 Fax: 479-444-1894 kpritchard@co.washington.ar.us

#### White

Tanya Burleson 315 North Spruce St Searcy, AR 72143 501-279-6204 Fax: 501-279-6260 whitecountyclerk@cablelynx.com

#### Woodruff

Becky Hicks 500 North Third St. Augusta, AR 72006 870-347-2871 Fax: 870-347-2608 woodruffcountyclerk@hotmail.com

#### Yell

Sharon Barnett 101 East 5th St. Danville, AR 72833 479-495-4850 Fax: 479-495-4875 yellclerk@arkansasclerks.com



# **Arkansas Secretary of State**

**Elections Division** 

State Capitol, Room 026 • Little Rock, AR 72201 501.682.1010 • 1.800.482.1127 • TDD/TTY 1.800.262.4704 www.sos.arkansas.gov